








## Pradhan Mantri Awas Yojana Government of Maharashtra

CSMC meeting 30<sup>th</sup> September 2016





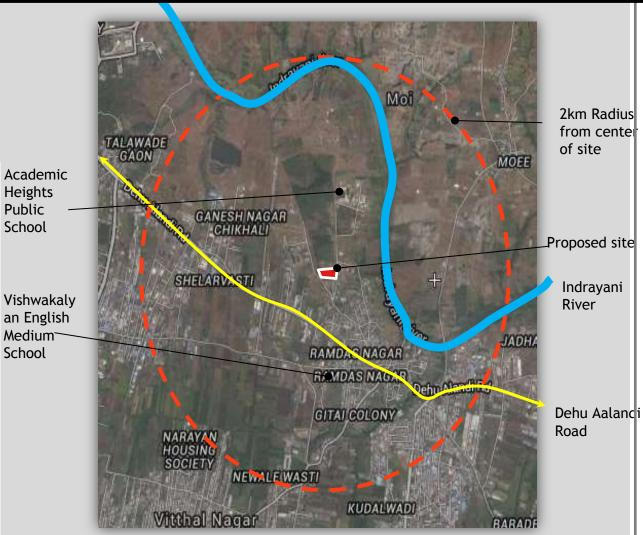
	AB	STRACT O	F PROJECTS	S APPROVED BY CSMC	
No. of	No. of	Gol	Collabor		CSMC
proposals	Houses	share	GoM share	e I.A.	Meeting
'	/ertical - I	(ISSR)			
1	2356	23.56	23.56	Solapur M.C.	8th
'	Vertical - I	II (AHP)			
27	<b>27</b> 67259 1008.88		672.59	MHADA	14 Projects in
					8th CSMC &
					13 Projects in
					10th CSMC
1	860	12.90	8.60	Amaravati M.C.	10th
1	30000	450.0	300.00	Solapur RAY Nagar Fedn.	9th
				With MHADA	
7	Vertical - I	V (BLC)			
1	6158	92.37	61.58	Amaravati M.C.	8th
1	1241	18.61	12.41	Akola M.C.	8th
				(388 Enhancement DUs	
				deferred by CSMC)	
32	32 107874 597.44 1		1078.74	TOTAL	

	ABSTRACT OF PROJECTS FOR CSMC APPROVAL												
			Rs. In Lakhs										
No. of proposals	No. of EWS Houses	Gol share	GoM share	I.A.									
	Vertica	al - III (AHP	)										
11	7423	11134.50	7423.00	MHADA									
1	860	1290.00	860.00	Barshi (Deferred by CSMC)									
12	8283	12424.50	8283.00	TOTAL									

# Construction Of 1154 Ews T/S At S. No. 1653 Pt Chikhali, Pimpri Chinchwad Pune DPR 1 |

LOCATION PLAN AND SITE RELATED INFORMATION





# Construction Of 1154 Ews T/S At S. No. 1653 Pt Chikhali, Pimpri Chinchwad Pune DPR 1



The entire layout comprises of 19 buildings with parking + 8 floors. The building are introvert looking towards landscape area and makes the flats premium. The site having D P roads from 3 sides. The open spaces is equally divided within the building clusters and also service space provided in the layout. Provision for fire tender and tunnel is made which is marked on the layout.



#### **UNIT PLANS**

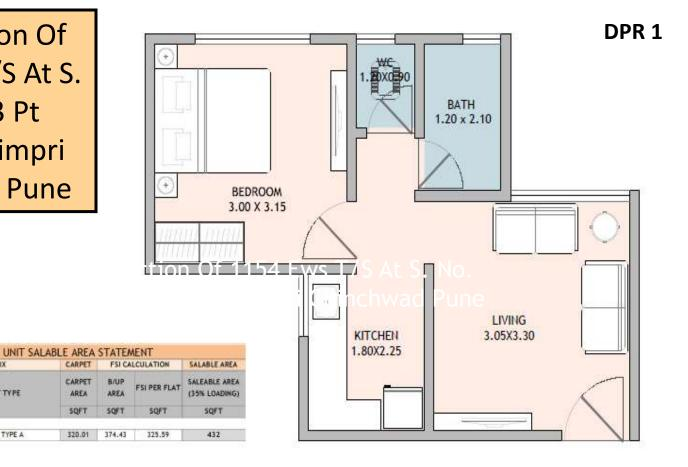
Construction Of 1154 Ews T/S At S. No. 1653 Pt Chikhali, Pimpri **Chinchwad Pune** 

PRODUCT MIX

UNIT TYPE

1 BHK TYPE A

SR NO



Unit plan designed to have external views for all habitable rooms. With minimum internal circulation area and dedicated kitchen planned makes the unit plan salable. While planning this although the rooms are compact, we have seen that the furniture and other spaces are neatly carved out makes the unit more functional.

AREA

320.01

## PROJECT INFORMATION: S.No. 1653(pt) Chikhali, Pimpri Chinchwad, Pune DPR 11

Rs. In Lakhs

Name of Scheme	Name of City / Impl. Agency	No. (	Of Dus		Proj	ect Cost	Gol Share	GoM Share	Beneficiary Share		
				Housing	Infra	Others	Total				
AHP (Scheme No.3) to		EWS	1154	7754.79	570.96	3374.74	11700.49				
DPR of construction of	PCMC	LIG									
1154 EWS houses		MIG						1731.00	1154.00	8815.49	
S.No.1653(pt), Chikhali, Pimpri-Chinchwad Dist.	MHADA	HIG									
Pune		Total	1154	7754.79	570.96	3374.74	11700.49				

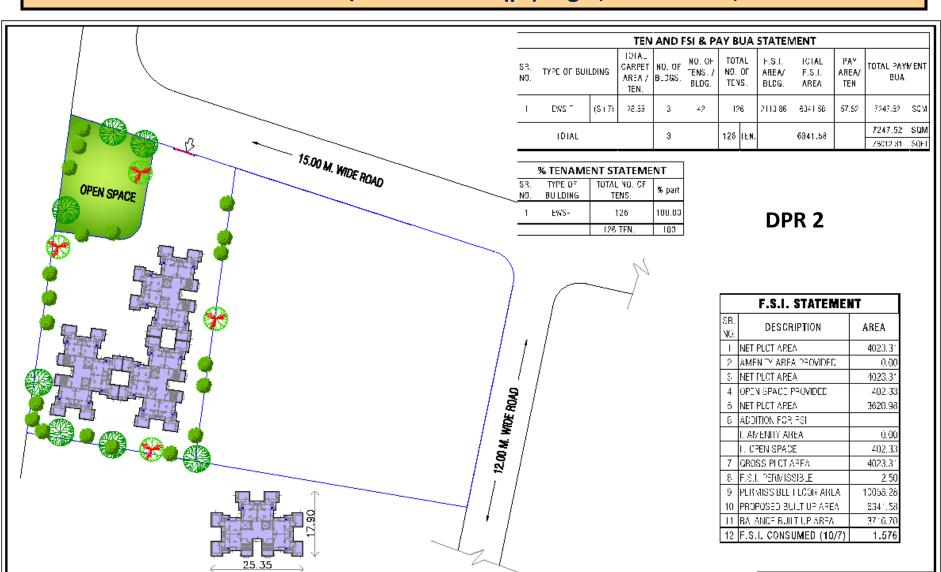
	PRO	)JECT II	NFORM	<b>IATION</b>			DPR 1		
	20 =2					40.44			
Carpet Area sq.mt. Of EWS	29.73	Tentati	Tentative Sale Price Per Unit 10.14						
Area of Land:		2.00ha							
Ownership of Land:		GOM							
Reservation on Land:		Residential							
No. of EWS beneficiaries co	vered in the	Gen	SC	ST	OBC	Other	Total		
project:		577	127	69	0	381	1154		
Whether the provisions of Civ	ic infrastructure h	nas been n	nade as pe	r applicable S	tate norms/	CPHEEO nor	rms/ IS code /		
NBC?									
i) Water Supply (Yes / No)		Yes							
ii) Sewerage (Yes / No)					Yes				
iii) Road (Yes / No)		Yes							
iv) Storm water drain (Yes / N	0)	Yes							
v) External Electrification (Yes	s / No)	Yes							
vi) Solid waste management (		Yes							
vii) Any other, Specify)				Rain water	r harvesting,	STP			

# Construction of 126 EWS T/s at S. No. 66 (pt) Dighi, Tal:- Haweli, Dist.:- Pune. DPR 21



- ☐ The proposed site is in Pimpri Chinchwad Municipal Corporation (PCMC) Area
- ☐ The area of proposed the said plot is 1.0 Hector. As per DP total land is under EWS Reservation. Entire 1.0Hector is proposed for EWS Housing for under PMAY.

#### Construction of 126 EWS T/s at S. No. 66 (pt) Dighi, Tal:- Haweli, Dist.:- Pune.



PLANNED BY:

\*PROJECT

PROPOSED HOUSING SCHEME OF LIG & EWS TYPE TENEMENTS ON C.T.S. 66 AT DIGHI, PIMPARI CHINCHWAD, PUNE, FOR P.H. & AD. BOARD.



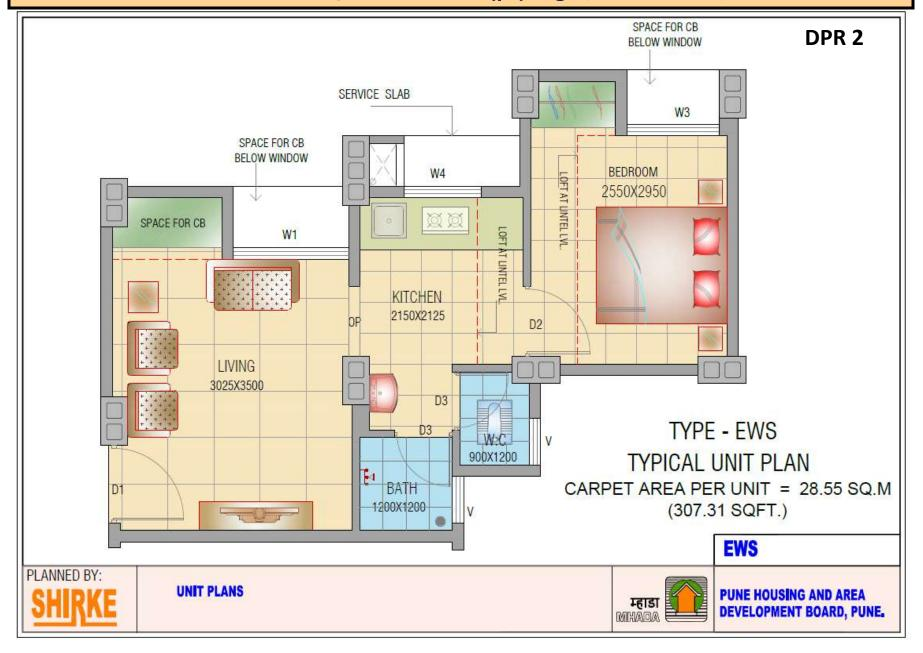




**DEVELOPMENT BOARD, PUNE.** 

LAYOUT PLAN - DIGHI, PUNE

#### Construction of 126 EWS T/s at S. No. 66 (pt) Dighi, Tal:- Haweli, Dist.:- Pune.



Rs. In Lakhs

							-			
Name of Scheme	Name of City / Impl. Agency	No. C	No. Of Dus			Gol Share	GoM Share	Beneficiary Share		
	r 01			Housing	Infra	Others	Total			
		EWS	126	858.13	123.9	248.01	1230.04			
AHP (Scheme No.3) to	PCMC	LIG								
DPR of construction of	1	MIG						189.00	126.00	915.03
126 EWS houses	, MHADA	IVIIU								
S.No.566(pt), Dighi,		HIG								
Tal.Haweli, Dist. Pune		Total	126	858.13	123.90	248.01	1230.04			

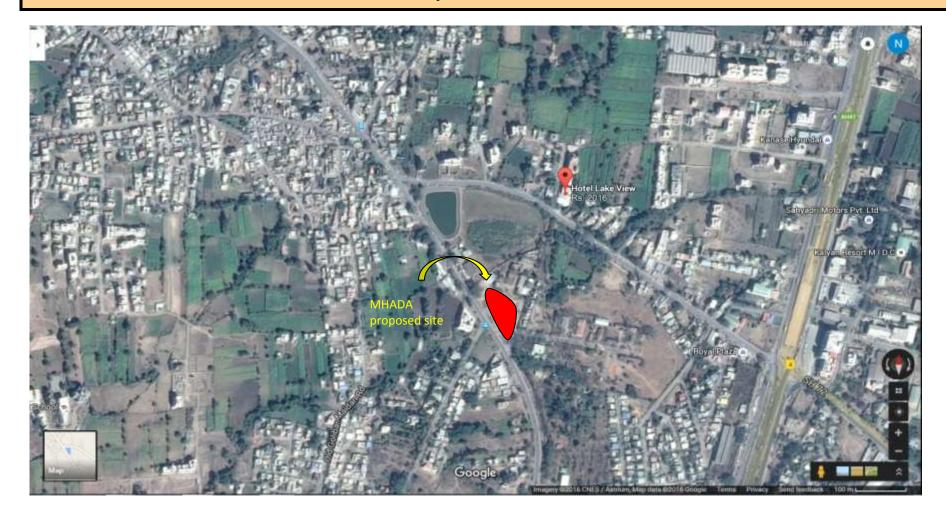
	PROJECT	T INFO	RMATI	ON	DPR 2			
Carpet Area sq.mt. Of EWS	28.55	Tentative	e Sale Pric	e Per Unit				
Area of Land:				23 Ha				
Ownership of Land:			G	OM				
Reservation on Land:			Resid	dential				
No. of EWS beneficiaries co	vered in the	Gen	SC	ST	OBC	Other	Total	
project:		63	14	8	0	41	126	
Whether the provisions of Civ	vic infrastructure has	been mad	le as per a	pplicable S	tate norms,	/ CPHEEO	norms/	
IS code / NBC?								
i) Water Supply (Yes / No)		Yes						
ii) Sewerage (Yes / No)		Yes						
iii) Road (Yes / No)		Yes						
iv) Storm water drain (Yes / N	lo)	Yes						
v) External Electrification (Ye	s / No)	Yes						
vi) Solid waste management	Yes							
vii) Any other, Specify)			R	ain water ha	rvesting,ST	Р		

#### **PUNE HOUSING & AREA DEVELOPMENT BOARD**

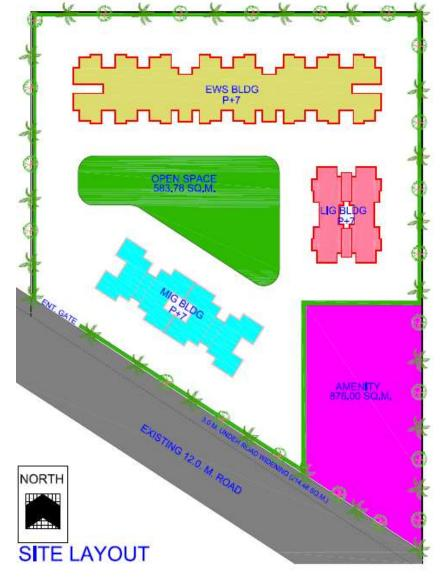
(A unit of MHADA)



Construction of 112 EWS T/S,56 LIG T/S & 56 MIG T/S at S. No. 49 A/1A Godoli, Dist. Satara . DPR 3







Construction of 112 EWS T/S,56 LIG T/S & 56 MIG T/S at S. No. 49 A/1A Godoli, Dist. Satara .

EWS TENEMENT UNIT PLAN



DPR 3



EWS UNIT CARPET AREA = 27.94 SQ.M. BUILT UP AREA = 38.73 SQ.M.

Construction of 112 EWS T/S,56 LIG T/S & 56 MIG T/S at S. No. 49 A/1A Godoli, Dist. Satara.

## PROJECT INFORMATION S.No. 49A/1A Godoli Dist. Satara DPR 3 I

Rs. In Lakhs

Name of Scheme	Name of City /	No. Of Dus			Project Cost				GoM Share	Beneficiary Share
	Impl. Agency			Housing	Infra	Others	Total			
AHP (Scheme No.3) to	Adj to	EWS	112	601.3	42.95	255.11	899.36			
DPR of construction of	Satara MC		56	617.08			/			
112 EWS + 56 LIG + 56	/	LIG		017.08	45.8	330.12	993.00			
MIG houses	MHADA	MIG	56	766.51	45.19	487.6	1299.30	168.00	112.00	619.36
S.No.49A/1A,Godoli,		HIG								
Dist. Satara		Total	224	1984.89	133.94	1072.83	3191.66			

## **PROJECT INFORMATION**

DPR 3 I

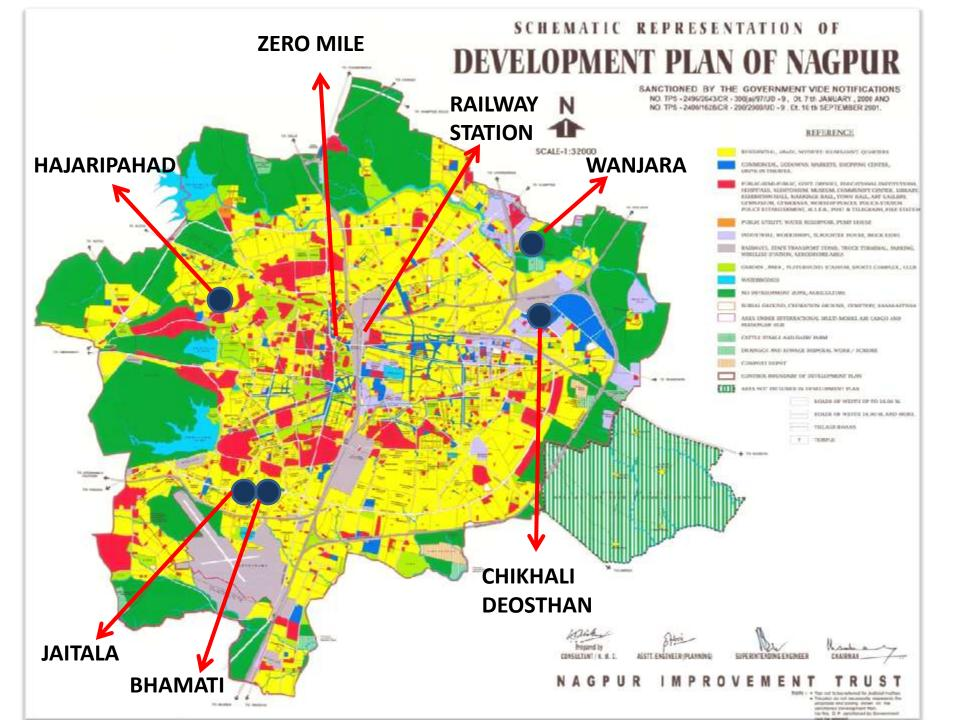
Carpet Area sq.mt. Of EWS	27.94	27.94 <b>Tentative Sale Price Per Unit</b> 8.03								
Area of Land:		0.61 Ha								
Ownership of Land:		GoM								
Reservation on Land:				R zone	2					
No. of EWS beneficiaries co	Gen	SC	ST	OBC	Other	Total				
the project:	56	13	7	0	36	112				
Whether the provisions of Civ	ic infrastruct	ture has be	een made	e as per a	pplicabl	e State no	orms/ CP	HEEO		
norms/ IS code / NBC?										
i) Water Supply (Yes / No)		Yes								
ii) Sewerage (Yes / No)		Yes								
iii) Road (Yes / No)		Yes								
iv) Storm water drain (Yes / N	lo)				Yes					
v) External Electrification (Ye	s / No)	Yes								
vi) Solid waste management	Yes									
vii) Any other, Specify)		Rain water harvesting,STP								

## CONSTRUCTION OF 401 EWS, 45 LIG & 312 MIG DUS AT 5 Locations in NAGPUR DPR 4 I

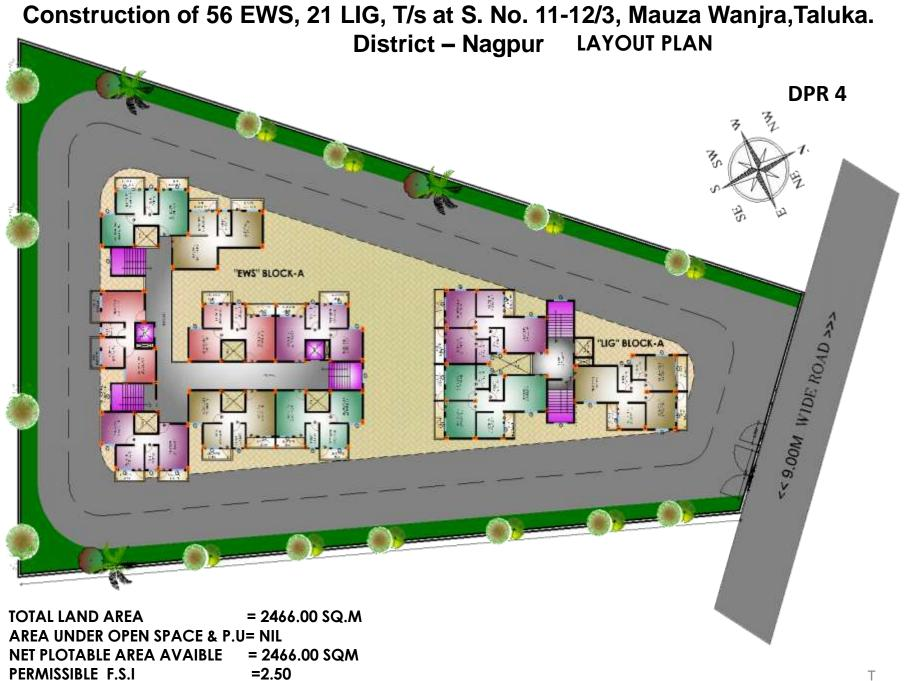
#### **DETAILS OF 401 EWS Ts**

#### **Cost Details**

Sr.	Location of		TS Pro	pposed		Housing	Infrastructure	Land	Others	Total
No.	Scheme	EWS	LIG	MIG	Total	EWS	EWS	EWS	EWS	EWS
1	2	3	4	5	6	7	8	9	10	11
1	Mouza- Wanjara S. No.11-12/3	56	21	0	77	454.83	104.73	0.26	114.98	674.80
2	Mouza- Jaitala S. No. 160	12	12	0	24	88.72	18.06	0.05	37.84	144.67
3	Mouza- Bhamti S.No.13/3	14	12	0	26	119.39	15.50	0.11	44.78	171.78
4	Mouza- Chikhali (Deosthan) S.No.46,49	264	0	180	444	2031.72	259.91	0.54	1004.66	3296.83
5	Mouza- Hajaripahad S.No.92/3	55	0	132	187	436.18	54.15	0.14	195.88	686.32
	Total	401	45	312	758	3122.84	452.35	1.10	1398.14	4974.43





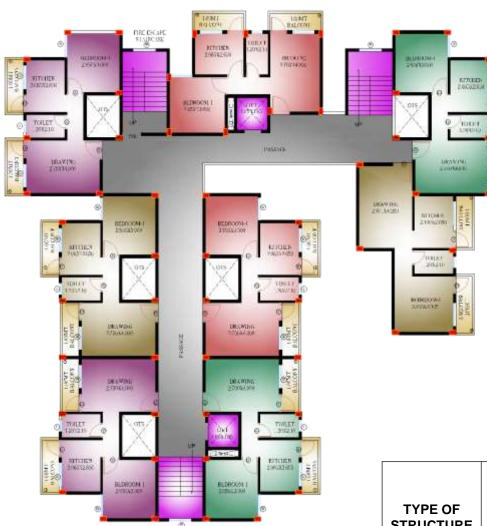


**PROPOSED F.S.I** 

=1.59

M

Construction of 56 EWS, 21 LIG, T/s at S. No. 11-12/3, Mauza Wanjra, Taluka. District – Nagpur

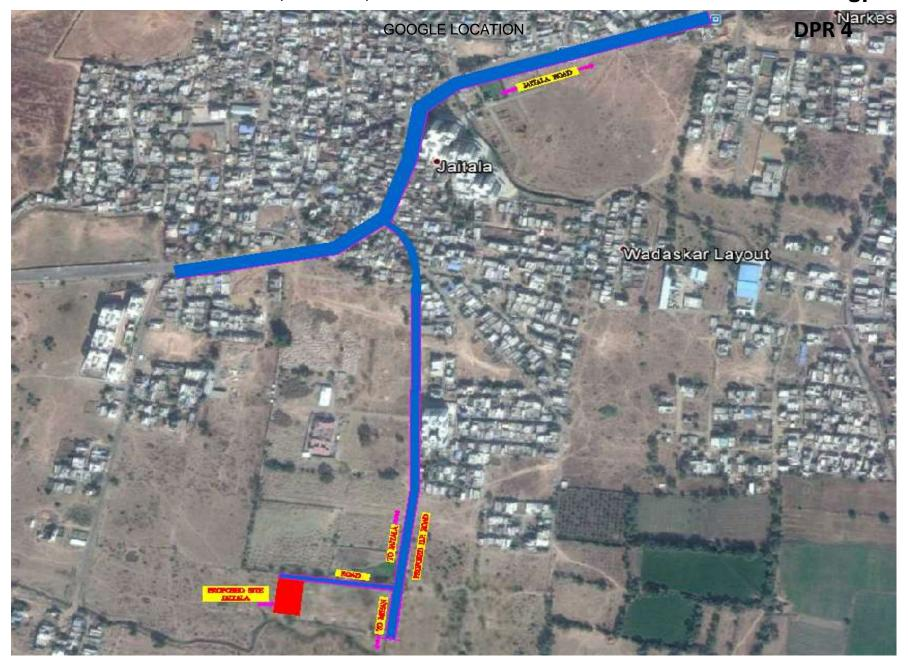




#### TYPICAL UNIT PLAN OF EWS

TYPE OF	NO OF FLATS PER FLOOR	TOTAL NO OF FLAT PER	TOTAL NO	CARPET AREA PER
STRUCTURE	PROPOSED	BUILDING	OF BUILDING	FLAT
G+7	8	56	1	29.53 SQ.M

Construction of 12 EWS, 12 LIG, T/s at Mouza-Jaitala S. No. 160 District - Nagpur



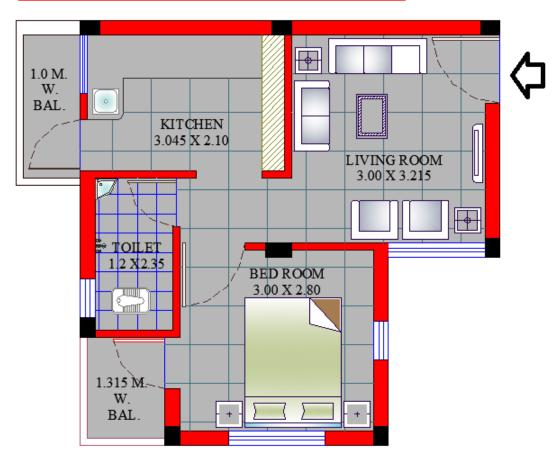
### Construction of 12 EWS, 12 LIG, T/s at Mouza-Jaitala S. No. 160 District - Nagpur



TOTAL LAND AREA — 1079.80 SQ.M.
PERMISSIBLE F.S.I - (2.50) — 2699.50 SQ.M.
NET AREA AVAILABLE FOR PLANNING — 2699..50 SQ.M
PROPOSED F.S.I. (1.144) — 1235.29 SQ.M

# Construction of 12 EWS, 12 LIG, T/s at Mouza-Jaitala S. No. 160 District – Nagpur DPR 4

### **TYPICAL UNIT PLAN FOR EWS**



CARPET AREA – 29.78 SQ.M.

Construction of 14 EWS, 12 LIG, T/s at Mouza-Bhamti S.No.13/3

District – Nagpur



## Construction of 14 EWS, 12 LIG, T/s at Mouza-Bhamti S.No.13/3 District – Nagpur DPR



## Construction of 14 EWS, 12 LIG, T/s at Mouza-Bhamti S.No.13/3 District – Nagpur

DPR 4

### **TYPICAL UNIT PLAN FOR EWS**



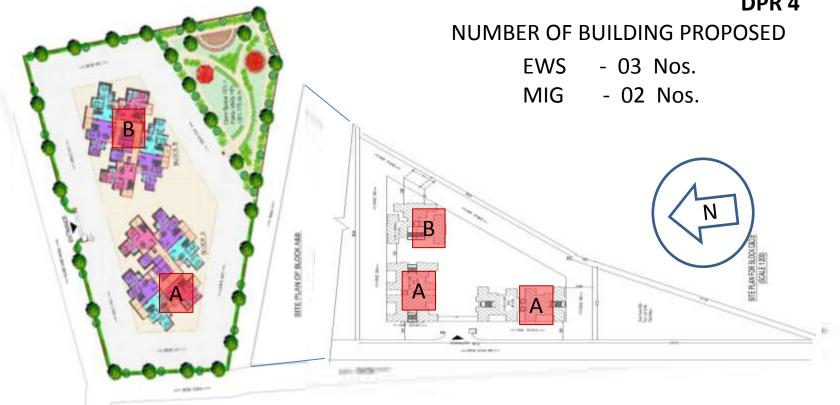
CARPET AREA - 29.98 SQ.M.

Construction of 264 EWS, 180 MIG, T/s at Mouza-Chikhali (Deosthan) S.No.46,49 District – Nagpur



### Construction of 264 EWS, 180 MIG, T/s at Mouza-Chikhali (Deosthan) S.No.46,49

# District - Nagpur LAYOUT PLAN DPR 4



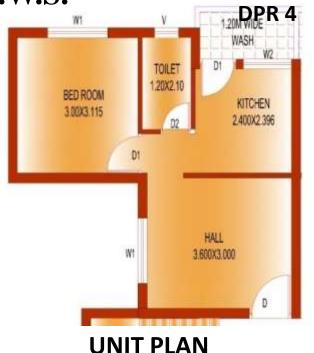
- ☐ TOTAL LAND AREA
- □ PROPOSED AREA
  OPEN SPACE & P.U. AREA
- NET PLOTABLE AREA AVAILABLE
- PERMISSIBLE FSI

- 13110.00 SQ.M
- 2861.637 SQ.M. (20%)
  - 10248.36 SQ.M
- 2.5

Construction of 264 EWS, 180 MIG, T/s at Mouza-Chikhali (Deosthan) S.No.46,49 District - Nagpur

TYPICAL FLOOR PLAN FOR E.W.S.





CARPET AREA PER FLAT – 29.90 SQ.M

- TYPE OF STRUCTURE G+12
- TOTAL NO OF BUILDING 01
- NO OF FLAT PER FLOOR 6
- TOTAL NO. OF FLAT PER BUILDING 72

Construction of 55 EWS, 132 MIG, T/s at Mouza-Hajaripahad S.No.92/3 District –



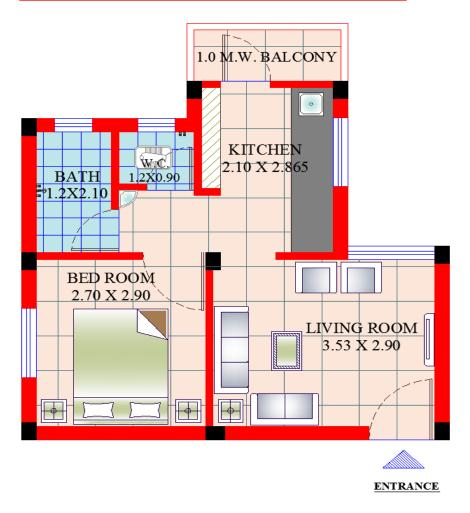
### Construction of 55 EWS, 132 MIG, T/s at Mouza-Hajaripahad S.No.92/3 District – Nagpur



- 1) TOTAL LAND AREA = 8681.656 SQ.M
- 2) REQUIRED OPEN SPACE (15%) = 1302.248 SQ.M
- 3) NET AREA AVIALABLE FOR PLANNING (1-2) = 7379.408 SQ.M
- 4) PERMISSIBLE F.S.I. (2.50) =18448.52 SQ.M
- 5) PROPOSED F.S.I. 2.189 =16152.158 SQ.M

# Construction of 55 EWS, 132 MIG, T/s at Mouza-Hajaripahad S.No.92/3 District – Nagpur TVDICAL HALLE DI ANTE DE LA CONTROL DE LA

## **TYPICAL UNIT PLAN FOR EWS**



CARPET AREA = 29.80 SQ.M

PROJECT INFORMATION: Wanzara, Jaithala, Bhamti, Chikhli & Hazari pahad Nagpur

Rs. In Lakhs

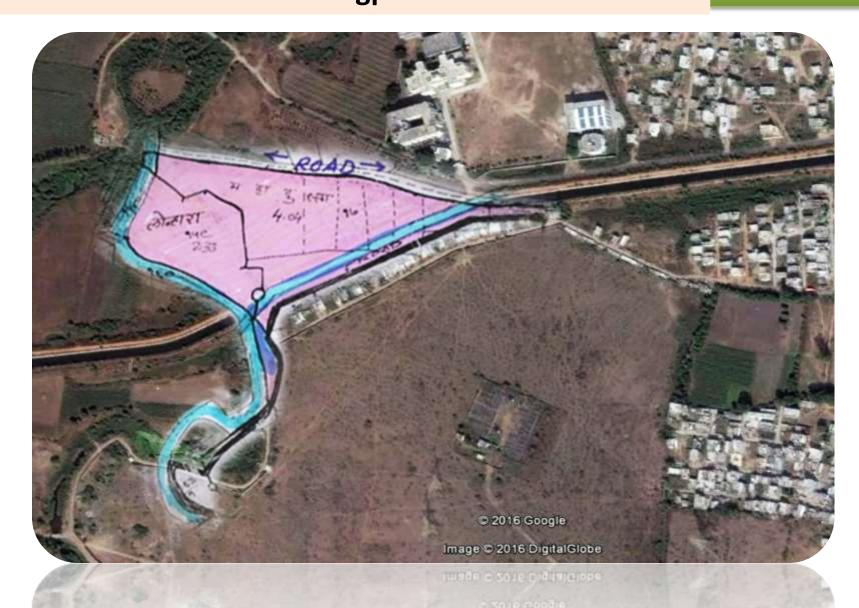
Name of Calcura	Name of City	No. Of Dus		Project Cost				Gol	GoM	Beneficiary			
Name of Scheme	Impl. Agency			Housing	Infra	Others	Total	Share	Share	Share			
Approval to proposals		EWS	401	3122.84	452.35	1399.24	4974.43						
No.3) to DPR of	ra, / MHADA	Manage	Nagaur	Magnur	LIG	45	341.02	79.80	204.70	625.52			
Construction of 401T/s EWS, Mouza-wanzara,		MIG	312	7769.34	767.10	2319.66	10856.10	601.50	401.00	3971.93			
Jaithala, Bhamti, Chikl;i(Devasthan) &		our -	HIG	0									
Hazari pahad Nagpur City At 5 Locations			Total	758	11233.20	1299.25	3923.60	16456.05					

	PR	OJECT	INFOR	MATIO	N	[	OPR 4 I			
Carpet Area sq.mt. Of	29.53 to	.53 to								
EWS	29.98	Ten	tative Sal	e Price Pe	r Unit	12.05 t	o 12.48			
Area of Land:				2.84 Ha						
Ownership of Land:				MHADA						
Reservation on Land:				R-Zone						
No. of EWS beneficiaries co	overed in the	vered in the Gen SC ST OBC Other To								
project:	201 45 24 0 131 4									
Whether the provisions of Civic infrastructure has been made as per applicable State norms/										
CPHEEO norms/IS code / I	NBC?									
i) Water Supply (Yes / No)					YES					
ii) Sewerage (Yes / No)					YES					
iii) Road (Yes / No)					YES					
iv) Storm water drain (Yes	/ No)				YES					
v) External Electrification (\	Yes / No)				YES					
vi) Solid waste managemen	nt (Yes / No)				YES					
vii) Any other, Specify)					NO					
viii) In case, any infrastruction been proposed, reason the										

# Construction Of 2016 Flats Under EWS At Mouza Mahadula S.No. 23/2 & Lonara S.No. 143,144, Dist - Nagpur

DPR 5 I

**GOOGLE MAP** 



DPR 5



- 1) TOTAL LAND AREA = 63700 SQ.M
- 2) REQUIRED OPEN SPACE (10%) = 6370SQ.M
- 3) NET AREA AVIALABLE FOR PLANNING (1-2) = 57330 SQ.M
- 4) PERMISSIBLE F.S.I. (2.50 ) = 87587.5 SQ.M
- 5) PROPOSED F.S.I. -2.09 = 73225.15 SQ.M



Construction Of 2016 Flats Under EWS At Mouza Mahadula S.No. 23/2 & Lonara S.No. 143,144, Dist - Nagpur

#### **TYPICAL UNIT PLAN**

DPR 5



CARPET AREA = 29.911
SQ.M

### PROJECT INFORMATION: Mouza mahadulla s.no. 23/2 and Lonara s.no. 143/144

								Rs. In Lakh	ıs D	PR 5 I		
Name City Name of Scheme		No. Of Dus			Proje	ct Cost		Gol	GoM	Beneficia		
	Impl.							Share	Share	ry Share		
	Agency			Housing	Infra	Others	Total					
AHP (Scheme		EWS	2016	14147.16	1458.40	7778.02	23383.58					
No.3) to DPR of Construction of		Nagarra	f	LIG								
2016 T/s EWS, Mouza- Mahadulla S.No.23/2 and	Nagpur / MHADA	MIG						3024.00	2016.00	18343.58		
Lonara S.No.143/144		HIG										
Nagpur		Total	2016	14147.16	1458.40	7778.02	23383.58					

### **PROJECT INFORMATION**

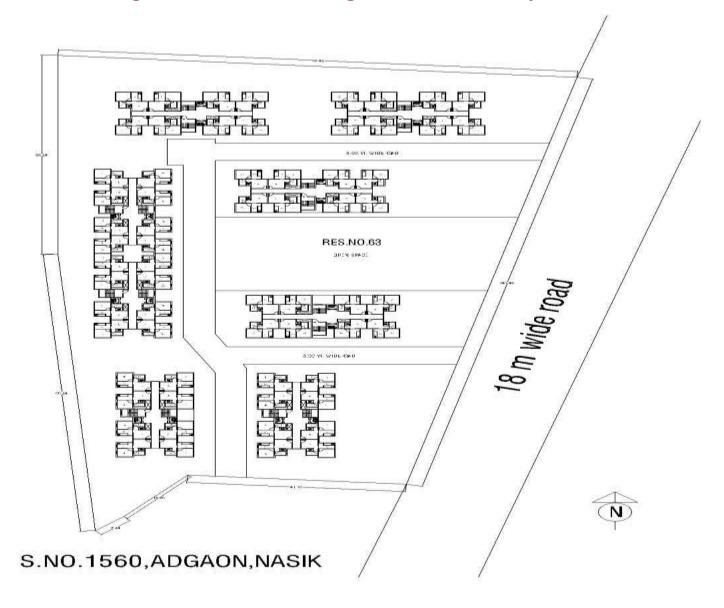
Carpet Area sq.mt. Of	29.91	Tentative	Sale Pric	e Per Unit		11.6					
Area of Land:		Teritative	. Sale Tile	5.53 Ha							
Ownership of Land:				MHADA							
Reservation on Land:											
		R-Zone									
No. of EWS beneficiaries c	overed in the	Gen	SC	ST	OBC	Other	Total				
project:		1008	665		2016						
Whether the provisions of	Civic infrastru	vic infrastructure has been made as per applicable State norms/CPHEE									
norms/ IS code / NBC?											
i) Water Supply (Yes / No)		YES									
ii) Sewerage (Yes / No)		YES									
iii) Road (Yes / No)					YES						
iv) Storm water drain (Yes	/ No)				YES						
v) External Electrification (	Yes / No)				YES						
vi) Solid waste manageme	nt (Yes / No)				YES						
vii) Any other, Specify)			NO								
viii) In case, any infrastruc	ture has not										
been proposed, reason the	reof				•••••						

## Construction of 448 EWS Tenements on D.P. reservation No. 63 of Public Housing on S. No. 1560 Adgaon, Nashik city, Nashik

- ☐ Adgaon is in Nashik Municipal Corporation area Nashik.
- As per proposed DP, Land is under D. P. reservation No. 63 of Public Housing.
- ☐ 448 Tenements comprising 448 T/s EWS is considered as per 2.5 FSI available for MHADA



## Construction of 448 EWS Tenements on D.P. reservation No. 63 of Public Housing on S. No. 1560 Adgaon, Nashik city, Nashik DPR 6



## Construction of 448 EWS Tenements on D.P. reservation No. 63 of Public Housing on S. No. 1560 Adgaon, Nashik city, Nashik

DPR 6



TYPICAL E.W.S.TENEMENT

CARPET AREA = 29 SQ.M

### PROJECT INFORMATION: s.no. 1560 Adgaon Nashik

DPR 6

Name of Scheme	Name of City	No. O	of Dus		Projec	t Cost		Gol Share	GoM Share	Beneficiary Share
	Impl. Agency			Housing	Infra	Others	Total			
AHP (Scheme No.3) to		EWS	448	2673.1	305.22	1344.87	4323.19			
DPR of Construction	Nashik	LIG								
of 448 T/s EWS	/	MIG						672.00	448.00	3203.20
Adgaon S.No 1560 Dist Nashik	MHADA	HIG								
DISCINGSIIIK		Total	448	2673.10	305.22	1344.87	4323.19			

### **PROJECT INFORMATION**

DPR 6

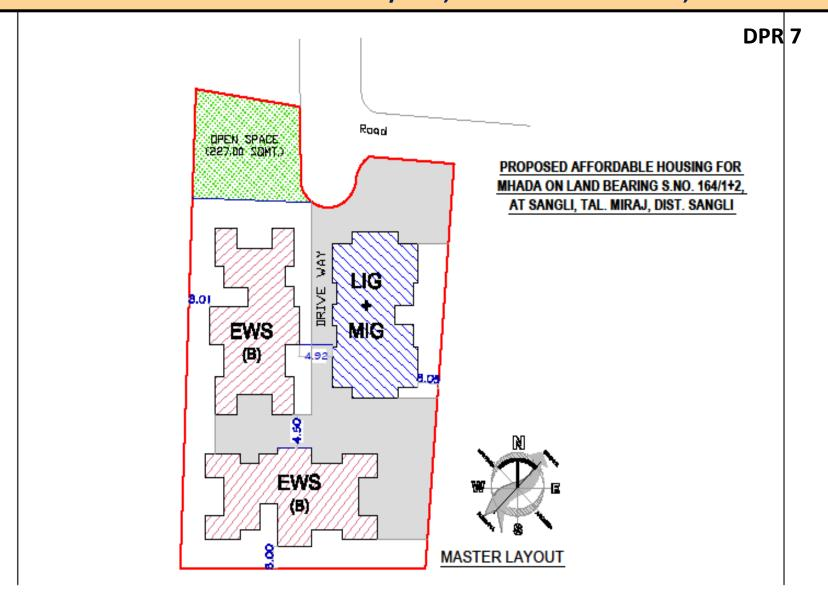
Carpet Area sq.mt. Of EWS	29	Tentative	e Sale Pric	e Per Unit		9.65				
Area of Land:				1.04 Ha						
Ownership of Land:		Govt. Land								
Reservation on Land:			Pι	ıblic Housir	ıg					
No. of EWS beneficiaries c	overed in	Gen	SC	ST	OBC	Other	Total			
the project:		224	49	22	0	153	448			
Whether the provisions of C	ivic infrastru	ic infrastructure has been made as per applicable State norms/ CPHEEO								
norms/ IS code / NBC?										
i) Water Supply (Yes / No)		YES								
ii) Sewerage (Yes / No)				Υ	'ES					
iii) Road (Yes / No)				Υ	'ES					
iv) Storm water drain (Yes /	No)			Υ	'ES					
v) External Electrification (Y	es / No)			Υ	'ES					
vi) Solid waste management	t (Yes / No)			Υ	'ES					
vii) Any other, Specify)		NO								
viii) In case, any infrastructu	ıre has not									
been proposed, reason there	eof			•						

**DPR 7 III** 

CONSTRUCTION OF 48 EWS, 12 LIG & 4 MIG TYPE AFFORDABLE UNITS ON LAND BEARING S.NO. 164/1+2, AT- KARNAL ROAD, SANGLI.

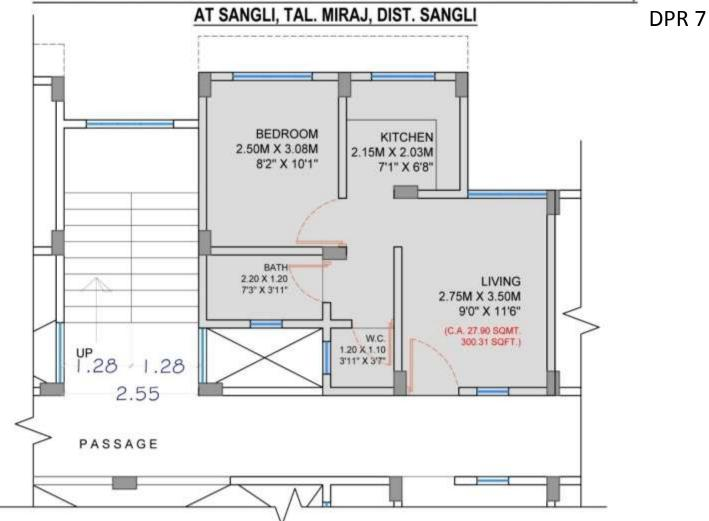


## CONSTRUCTION OF 48 EWS, 12 LIG & 4 MIG TYPE AFFORDABLE UNITS ON LAND BEARING S.NO. 164/1+2, AT- KARNAL ROAD, SANGLI.



## CONSTRUCTION OF 48 EWS, 12 LIG & 4 MIG TYPE AFFORDABLE UNITS ON LAND BEARING S.NO. 164/1+2, AT- KARNAL ROAD, SANGLI.

#### PROPOSED AFFORDABLE HOUSING FOR MHADA ON LAND BEARING S.NO. 215/3,



TYPICAL UNIT PLAN OF EWS TYPE FOR BUILDING "A"

CARPET AREA = 27.90 SQMT. (300.31 SQFT)

### PROJECT INFORMATION: S.no. 164(pt) 1+2 Sangli DPR 7

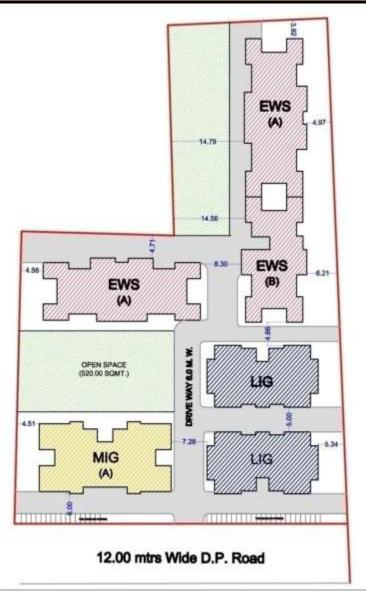
Name of Scheme	Name of City / Impl. Agency	No. C	No. Of Dus		Project	Cost		Gol Share	GoM Share	Beneficiary Share
	illipli. Agelicy			Housing	Infra	Others	Total			
AHP (Scheme No.3) to	Sangli	EWS	48	285.32	41.61	144.43	471.36			
DPR of construction of 48	/	LIG	12	109.82	22.74	54.4	186.96			
EWS houses S.NO. 164(pt) 1+2 Sangli	MHADA	MIG	4	51.93	13.55	29.72	95.2	72.00	48.00	351.36
= - · /   · · · · · · · · · · · · · ·		HIG								
		Total	64.00	447.07	77.90	228.55	753.52			

	PRO	JECT IN	IFORM <i>A</i>	ATION			DF	PR 7		
Carpet Area sq.mt. Of EWS	29.7	Tentativ	ve Sale Price	Per Unit		9.8	2			
Area of Land:				0.226 Ha						
Ownership of Land:				GoM						
Reservation on Land:		R Zone								
No. of EWS beneficiaries cover	red in the	d in the Gen SC ST OBC Other Total								
project:		24	5	2	0	17	48			
Whether the provisions of Civic	infrastructure ha	as been ma	ide as per a	pplicable St	ate norms/	CPHEEO	norms/ IS	code /		
NBC?										
i) Water Supply (Yes / No)					Yes					
ii) Sewerage (Yes / No)					Yes					
iii) Road (Yes / No)					Yes					
iv) Storm water drain (Yes / No)					Yes					
v) External Electrification (Yes /	No)	Yes								
vi) Solid waste management (Ye	s / No)	Yes								
vii) Any other, Specify)	Rain water harvesting,STP									

Construction of 88 EWS, 32 LIG & 16 MIG Type Affordable
Units on Land bearing s.no.215/3, DPR 8 III
At-Sanjay Nagar, Sangli, Taluka- Miraj, Dist-Sangli.



## Construction of 88 EWS, 32 LIG & 16 MIG Type Affordable Units on Land bearing s.no.215/3, At-Sanjay Nagar, Sangli. DPR 8

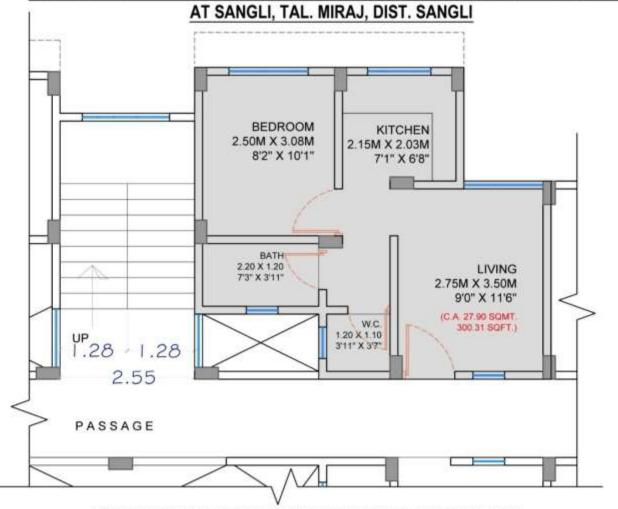


PROPOSED AFFORDABLE HOUSING FOR MHADA ON LAND BEARING S.NO. 215/3, AT SANGLI, TAL. MIRAJ, DIST. SANGLI



## Construction of 88 EWS, 32 LIG & 16 MIG Type Affordable Units on Land bearing s.no.215/3, At-Sanjay Nagar, Sangli. DPR 8

#### PROPOSED AFFORDABLE HOUSING FOR MHADA ON LAND BEARING S.NO. 215/3,



#### TYPICAL UNIT PLAN OF EWS TYPE FOR BUILDING "A"

CARPET AREA = 27.90 SQMT. (300.31 SQFT)

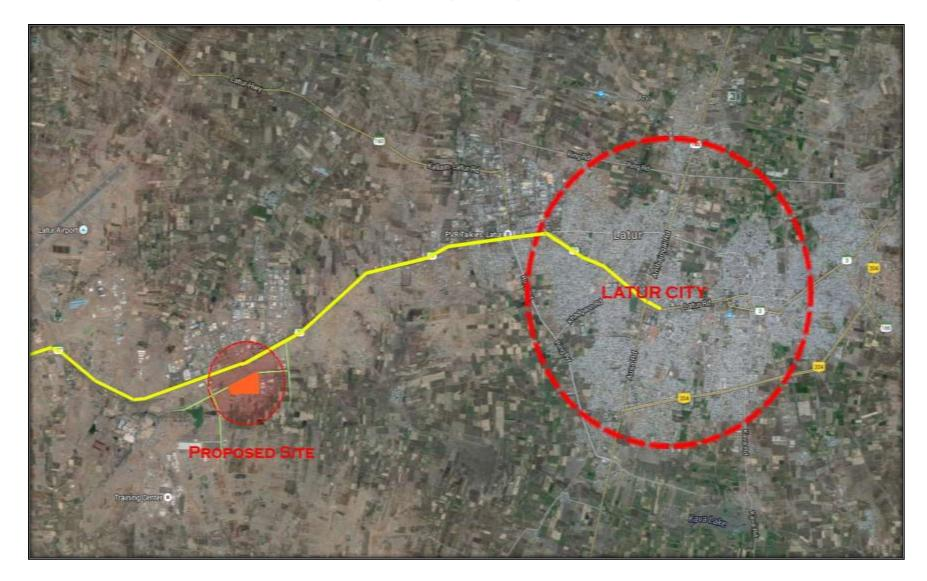
## PROJECT INFORMATION: S.no. 215/3 Sangli DPR 8

Name of Scheme	Name of City / Impl. Agency	No. O	No. Of Dus		Project	Cost		Gol Share	GoM Share	Beneficiary Share
				Housing	Infra	Others	Total			
AHP (Scheme No.3) to		EWS	88	517.2	86.00	266.24	869.44			
,	Sangli	LIG	32	312.67	46.00	164.21	522.88			
DPR of construction of		MIG	16	198.49	29.52	122.71	350.72	132.00	88.00	649.44
88 EWS houses S.NO.	MHADA	HIG								
215/3, SANGLI	אטחוווזו –	Total	136.00	1028.36	161.52	553.16	1743.04	-		

	PRO.	JECT IN	<b>IFORM</b>	ATION			DP	R 8		
Carpet Area sq.mt. Of EWS	29.7	Tentative	e Sale Pric	e Per Unit		9.8	8			
Area of Land:				0.60 Ha						
Ownership of Land:		GoM								
Reservation on Land:		R Zone								
No. of EWS beneficiaries c	overed in the	ered in the Gen SC ST OBC Other Total								
project:		44 10 4 0 30 88								
Whether the provisions of C	ivic infrastructure	e has been	made as	per applica	ble State ı	norms/ CP	HEEO no	rms/IS		
code / NBC?										
i) Water Supply (Yes / No)		Yes								
ii) Sewerage (Yes / No)					Yes					
iii) Road (Yes / No)					Yes					
iv) Storm water drain (Yes /	No)				Yes					
v) External Electrification (Y	es / No)	Yes								
vi) Solid waste management	t (Yes / No)	Yes								
vii) Any other, Specify)				Rain wate	r harvestir	ng,STP				

## CONSTRUCTION OF 1632 T/S EWS AND 768 T/S MIG ON PLOT NO R-1 ADDITIONAL MIDC AREA, LATUR. DPR 10 III

#### **SITE LOCATION**



## CONSTRUCTION OF 1632 T/S EWS AND 768 T/S MIG ON PLOT NO R-1 ADDITIONAL MIDC AREA, LATUR.

### TYPICAL FLOOR PLAN-(EWS) DPR 10

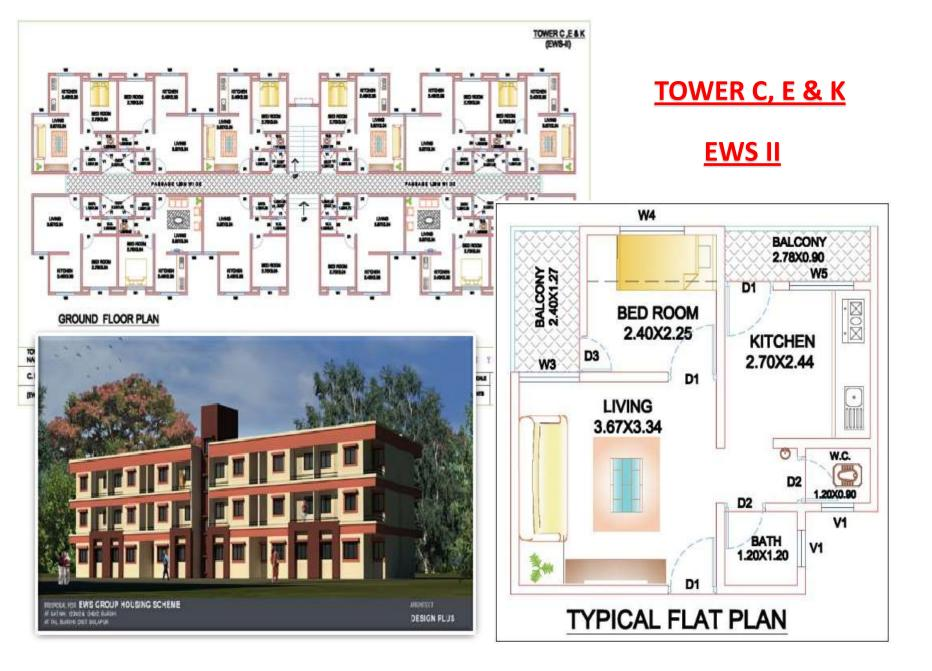


### **PROJECT INFORMATION: Additional MIDC Latur**

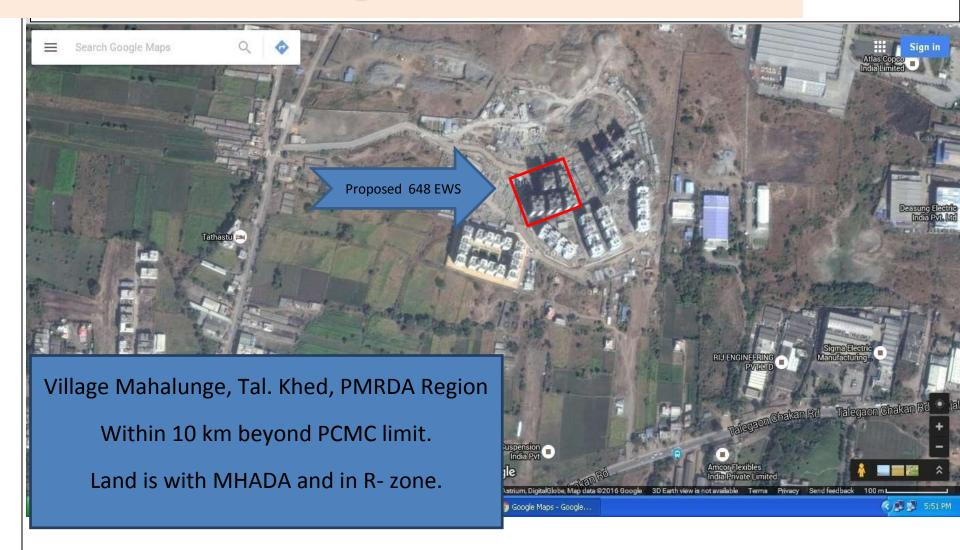
**DPR 10** 

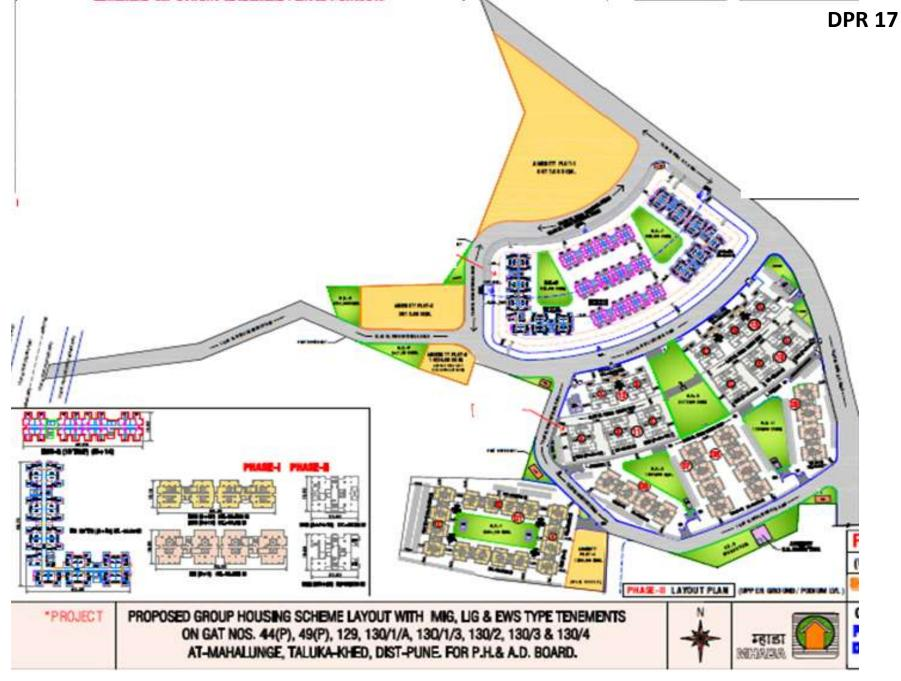
			NS: III EUNIIS								
Name of Scheme	Name of City /	City Project Cost / No. Of Dus				Gol - Share	GoM Share	Beneficiary Share			
	Impl. Agency			Housing	Infra	Others	Total				
AHP (Scheme No.3) to		EWS	1632	13570.34	1339.03	1247.37	16156.74				
DPR of Construction											
of 1632 EWS t/s , 768	Latur	LIG									
MIG t/s =2400 Houses	1	MIG	768	8970.24	471.64	12288.00	21729.88	2448.00	1632.00	12076.80	
& amenities.	MHADA	HIG									
Additional MIDC		1110									
(plot no R-1), Latur.		Total	2400	22540.58	1810.67	13535.37	37886.62				

Carpet Area sq.mt. Of EWS	28.94	Tentative	Sale Prio	ce Per Unit		9.9			
Area of Land:				15.00 Ha.					
Ownership of Land:				MHADA					
Reservation on Land:		Residential							
No. of EWS beneficiaries covered in	n the project:	Gen	SC	ST	OBC	Other	Total		
		832	180	98		522	1632		
Whether the provisions of Civic inf	astructure has been made as per applicable State norms/ CPHEEO norms/ IS								
code / NBC?									
i) Water Supply (Yes / No)		YES							
ii) Sewerage (Yes / No)					YES				
iii) Road (Yes / No)					YES				
iv) Storm water drain (Yes / No)					YES				
v) External Electrification (Yes / No	)				YES				
vi) Solid waste management (Yes /	No)	YES							
vii) Any other, Specify)					••••				
viii) In case, any infrastructure has									
proposed, reason thereof					•••••				

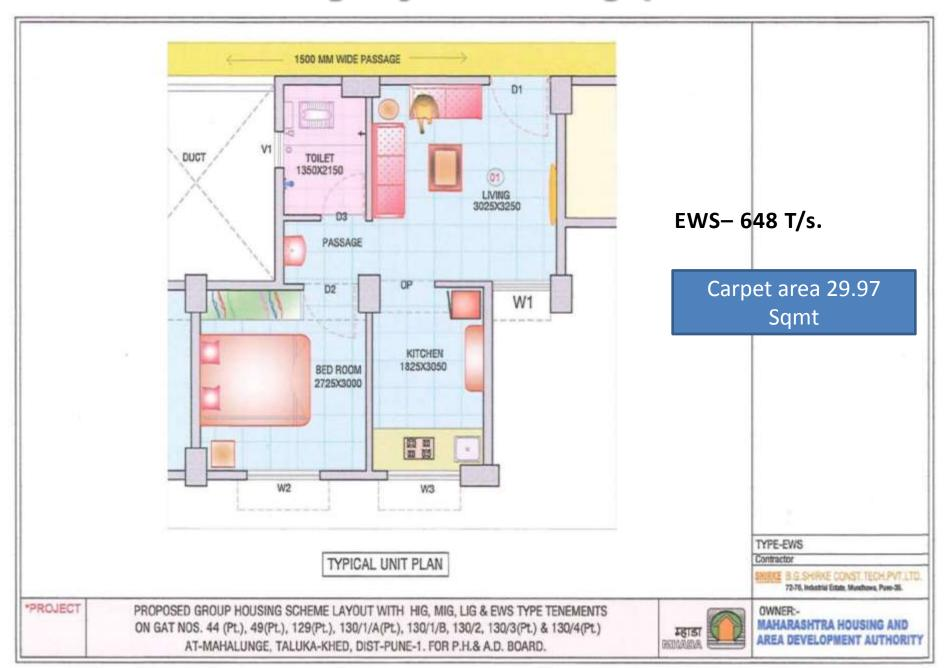


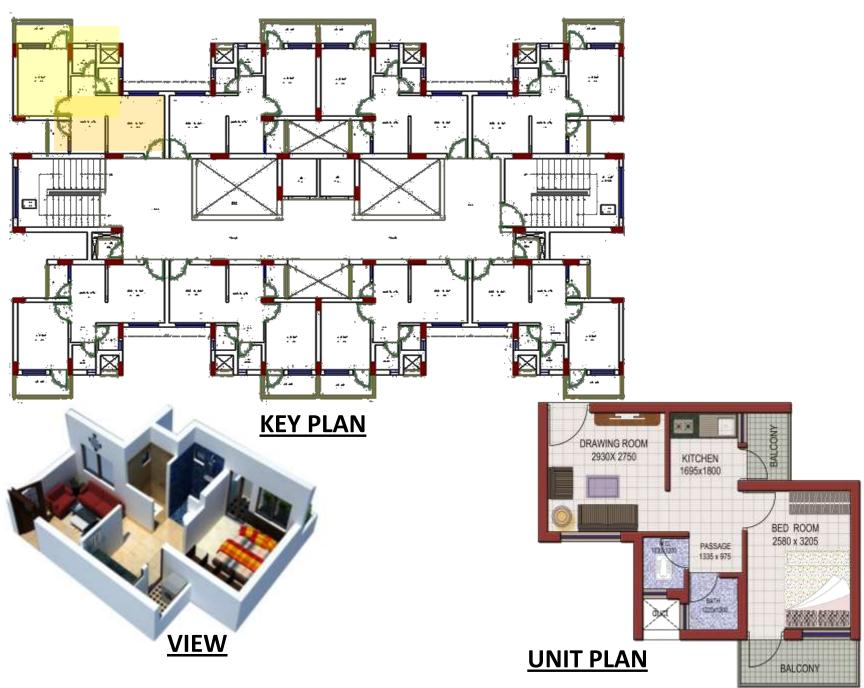
### Construction of 648 EWS Houses + 620 LIG = 1268 Houses at Mhalunge Tal. Maval Dist. Pune





### Housing Project at Mhalunge, Pune





### **Mhalunge Pune**

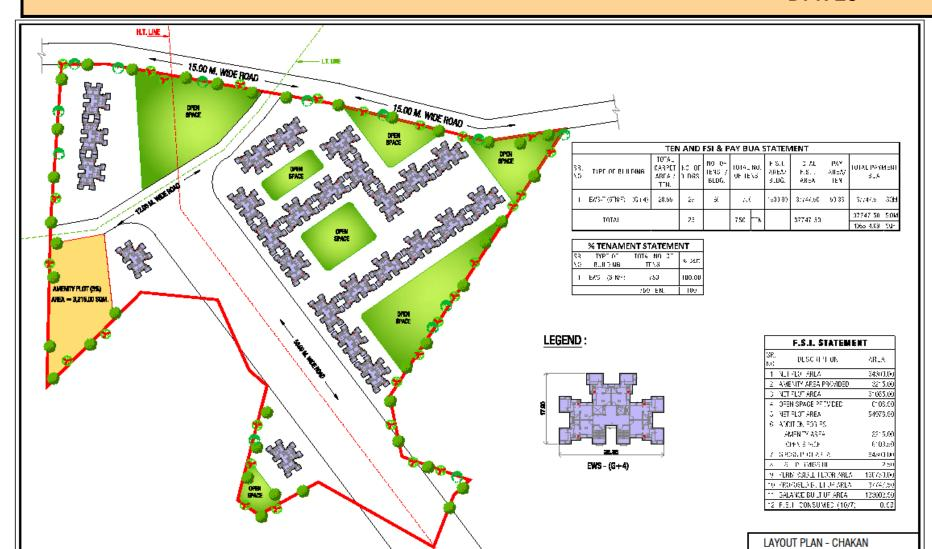
Name of City	No.	Of Dus		Projec	Gol Share	GoM		
Impl. Agency			Housing	Infra	Others	Total		Share
Mahalung	EWS	648	8060.97	1431.19	3564.17	13056.33		
e, Pune PMR	LIG	620	10791.46	1372.73	5557.33	17721.52	972.00	648.00
/ MHADA	Total	1268.0	18852.4	2803.9	9121.5	30777.9		

PROJECT INFORMATION DPR 1									
Carpet Area sq.mt. Of EWS	29.97	Tentativ	ve Sale Price	Per Unit					
Area of Land:		11.25 Ha							
Ownership of Land:	MHADA								
Reservation on Land:		Residential							
No. of EWS beneficiaries cove	ered in the	Gen	SC	ST	OBC	Other	Total		
project:		518	70	39	0	648			
Whether the provisions of Civic infrastructure has been made as per applicable State norms/ CPHEEO norms/									
IS code / NBC?									
i) Water Supply (Yes / No)	Yes								
ii) Sewerage (Yes / No)				Υe	es .				
iii) Road (Yes / No)				Ye	es es				
iv) Storm water drain (Yes / No	)	Yes							
v) External Electrification (Yes	Yes								
vi) Solid waste management (Y	Yes								
vii) Any other, Specify)	Solar system for common passage and parking, rain water								
harvesting,STP									

### Construction of 750 EWS at S. No818 (618) (pt) Chakan, Tal Khed, Dist. Pune. DPR 20 II



## Construction of 750 EWS at S. No818 (618) (pt) Chakan, Tal Khed, Dist. Pune. Der 20



PLANNED BY: SHIRKE

\*PROJECT

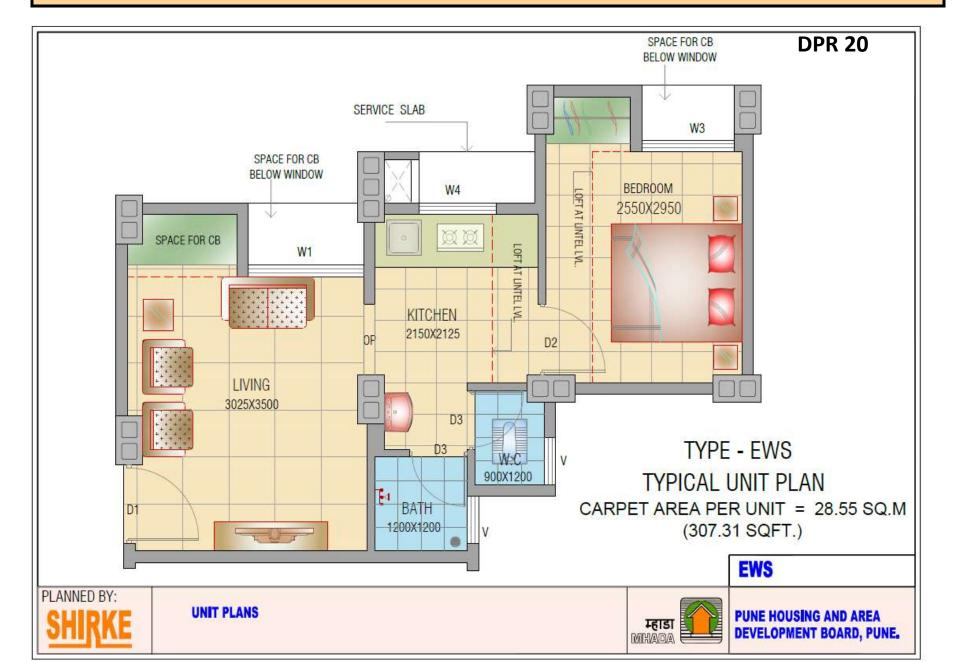
PROPOSED HOUSING SCHEME OF LIG & EWS TYPE TENEMENTS
ON C.T.S. 818 (681) AT CHAKAN, TAL.- KHED, DIST.-PUNE-1. FOR P.H. & AD. BOARD.





PUNE HOUSING AND AREA DEVELOPMENT BOARD, PUNE.

#### Construction of 750 EWS at S. No818 (618) (pt) Chakan, Tal Khed, Dist. Pune.



### PROJECT INFORMATION: S.no. 818(618) Chakan Dist Pune DPR 20

	No. III Laniio									
Name of Scheme	Name of City /	/ No. Of Dus			Proje	ct Cost	Gol Share	GoM Share	Beneficiary Share	
	Impl. Agency			Housing	Infra	Others	Total			
AHP (Scheme No.3)	PMR	EWS	750	4757.39	397.72	2127.7	7282.81			
to DPR of		LIG								
construction of 750	MHADA	MIG						1125.00	750.00	5407.81
EWS houses		DIIVI								0.101.102
S.No.818(618),		HIG								
Chakan, Dist. Pune		Total	750.00	4757.39	397.72	2127.70	7282.81			

	PRC	JECT II	NFOR	MATIO	N		DPR 2	20		
Carpet Area sq.mt. Of EWS	28.55	Tentative Sale Price Per Unit 9.71								
Area of Land:		6.43 Ha								
Ownership of Land:		GoM								
Reservation on Land:		R zone								
		,								
No. of EWS beneficiaries covered in		Gen	SC	ST	OBC	Other	Total			
the project:	the project:		83	45	0	247	750			
Whether the provisions of Civic infrastructure has been made as per applicable State norms/ CPHEEO						.0				
norms/ IS code / NBC?										
i) Water Supply (Yes / No)		Yes								
ii) Sewerage (Yes / No)	Yes									
iii) Road (Yes / No)	Yes									
iv) Storm water drain (Yes /	Yes									
v) External Electrification (\	Yes									
vi) Solid waste managemen	Yes									
vii) Any other, Specify)	Rain water harvesting,STP									

