








Pradhan Mantri Awas Yojana Government of Maharashtra

CSMC meeting 22nd July 2016





Rs. In Lakhs

Name of Scheme	Name of City /	No. Of Dus			Projec	t Cost		Gol Share	GoM Share	Benefici ary
	Impl. Agency				Infra	Others	Total			Share
	Barshi /	EWS	860	5393.35	160.33	383.3	5936.93			
AHP (Scheme No.3) to DPR of construction of 860 EWS houses at Barshi, Dist. Solapur.	Jointly by Barshi	LIG								
	Municipal council and	MIG						1290.00	860.00	3786.93
	Private Developer R.S.	HIG								
	Mirgane Engg. Devlopers	Total	860	5393.4	160.33	383.3	5936.93			

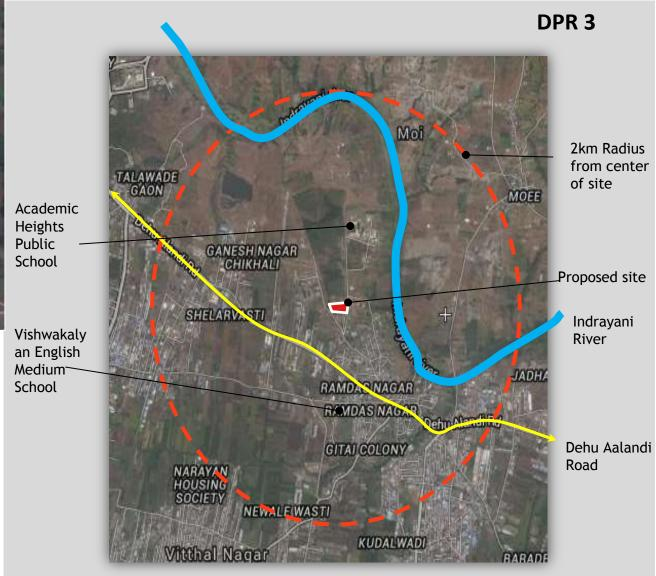
	Р	PROJECT INFORMATION							
	29.18					6.85			
Carpet Area sq.mt. Of	29.13	Tentat	ive Sale P	rice Per	7.04				
EWS	29.13		Unit			6.99			
	29.13	6.83							
Area of Land:			2.	06 Ha.					
Ownership of Land:	Private (Private	partner	being owr	er initiated	d the prop	osal throu	igh ULB)		
Reservation on Land:		R- Zone							
No. of EWS beneficiarie	es covered in	Gen	SC	ST	OBC	Other	Total		
the project:						860			
Whether the provision	s of Civic infrastr	ucture h	as been i	made as p	er applica	able State	e norms/		
CPHEEO norms/IS cod	e / NBC?								
i) Water Supply (Yes / N	No)	YES							
ii) Sewerage (Yes / No)		YES							
iii) Road (Yes / No)				Υ	ΈS				
iv) Storm water drain (Yes / No)			Y	ΈS				
v) External Electrification	YES								
vi) Solid waste manage	YES								
vii) Any other, Specify)	Rain water harvesting is considered								
viii) In case, any infrast been proposed, reasor		NA							

GOOGLE SITE LOCATION

LOCATION PLAN AND SITE RELATED INFORMATION



Construction Of 1154 Ews T/S At S. No. 1653 Pt Chikhali, Pimpri Chinchwad Pune





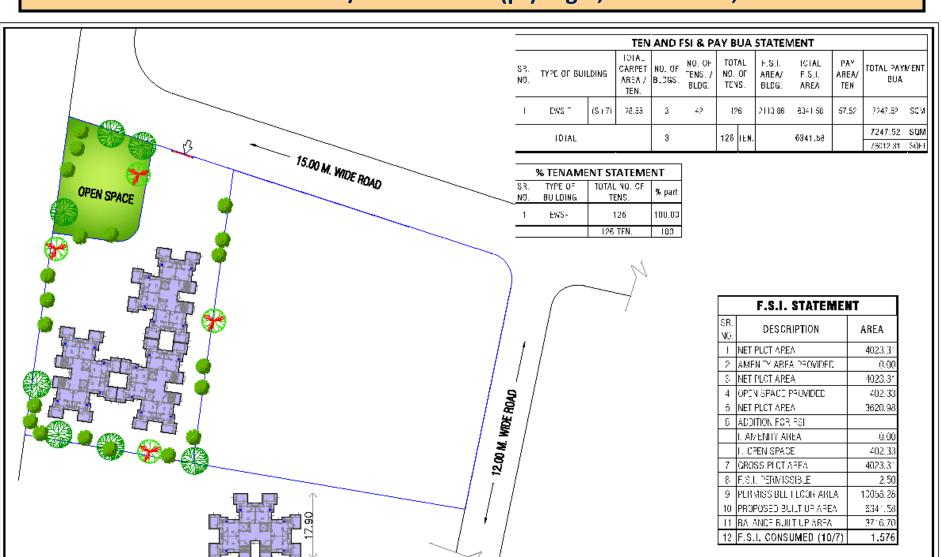
Construction of 126 EWS T/s at S. No. 66 (pt) Dighi, Tal:- Haweli, Dist.:- Pune. DPR 4



☐ The proposed site is in Pimpri Chinchwad Municipal Corporation (PCMC) Area

[☐] The area of proposed the said plot is 1.0 Hector. As per DP total land is under EWS Reservation. Entire 1.0Hector is proposed for EWS Housing for under PMAY.

Construction of 126 EWS T/s at S. No. 66 (pt) Dighi, Tal:- Haweli, Dist.:- Pune.



PLANNED BY:

SHIRKE

*PROJECT

PROPOSED HOUSING SCHEME OF LIG & EWS TYPE TENEMENTS ON C.T.S. 66 AT DIGHI, PIMPARI CHINCHWAD, PUNE, FOR P.H. & AD. BOARD.







PUNE HOUSING AND AREA DEVELOPMENT BOARD, PUNE.

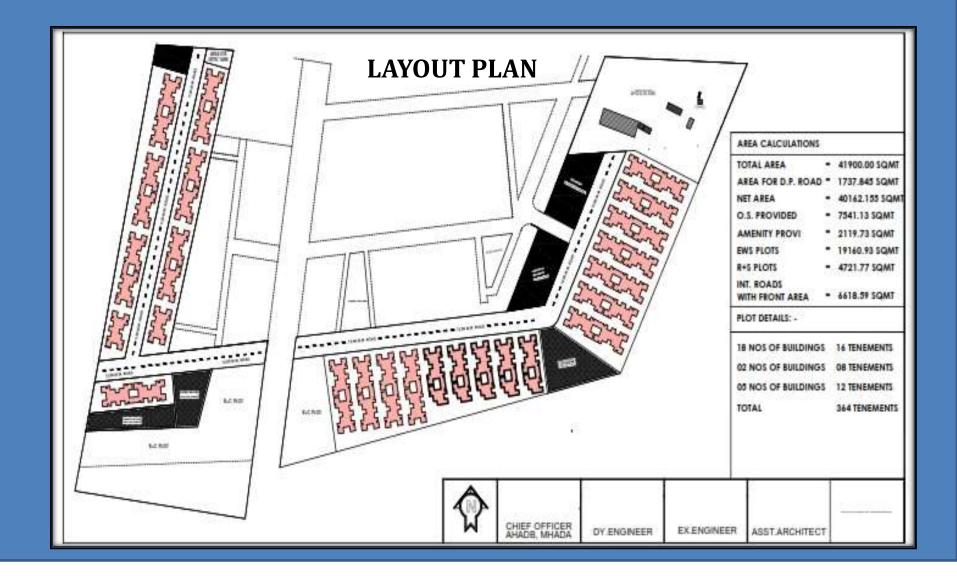
LAYOUT PLAN - DIGHI, PUNE

CONSTRUCTION OF 364 EWS T/S AT S.NO. 488 (PART) JALNA DIST. JALNA DPR 6

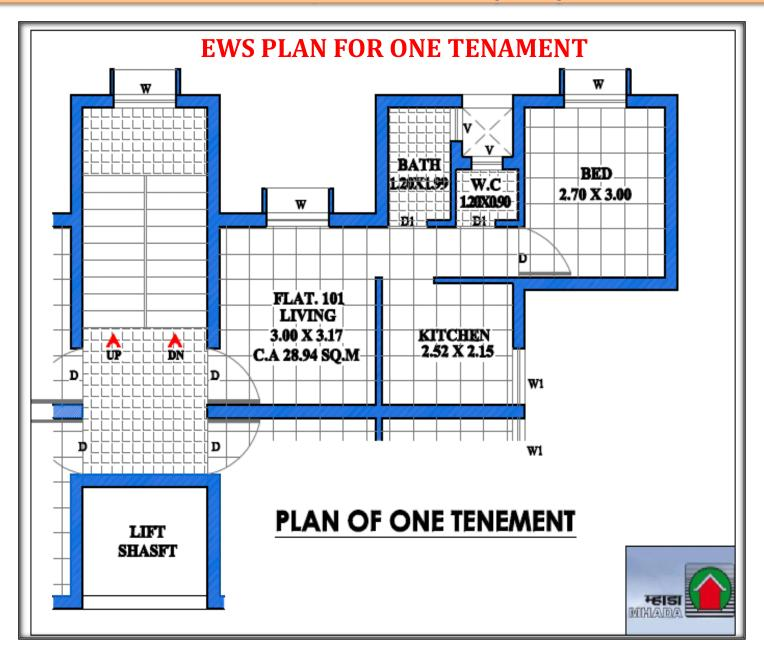
SITE LOCATION



CONSTRUCTION OF 364 EWS T/S AT S.NO. 488 (PART) JALNA DIST. JALNA



CONSTRUCTION OF 364 EWS T/S AT S.NO. 488 (PART) JALNA DIST. JALNA



Rs. In Lakhs

		1		,				KS. IN Lakns	1	
Name of Scheme	Name of City	No. C	of Dus		Pro	oject Cost	Gol Share	GoM	Beneficiary	
	Impl. Agency			Housing	Infra	Others	Total		Share	Share
		EWS	364	2339.3	320.43	434.26	3094.00			
AHP (Scheme No.3) to	Jalna	LIG								
DPR of Construction of 364 EWS t/s at	1	MIG						546.00	364.00	2184.00
S.No.488(Part) Jalna		HIG								
		Total	364	2339.3	320.43	3094.00	5753.74			

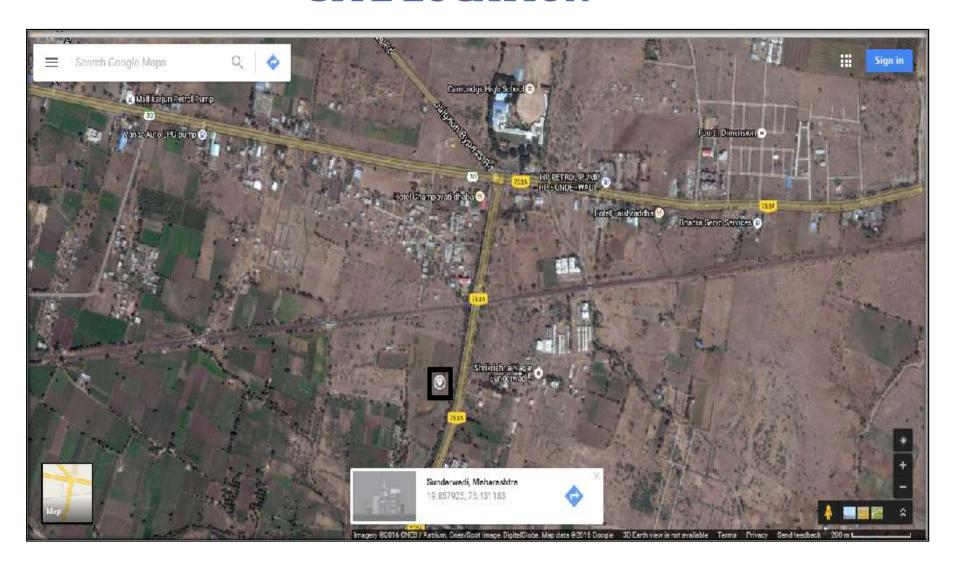
PROJECT INFORMATION

Carpet Area sq.mt. Of EWS	29.56	Tentative	e Sale Price	e Per Unit		8.5			
Area of Land:				1.19 Ha.					
Ownership of Land:		MHADA							
Reservation on Land:		Residential							
No. of EWS beneficiaries co	vered in	Gen	SC	ST	OBC	Other	Total		
the project:		186	40	22		116	364		
Whether the provisions of Civ	vic infrastruct	ure has be	en made a	s per applic	able State r	norms/CPHE	EO norms/		
IS code / NBC?									
i) Water Supply (Yes / No)					YES				
ii) Sewerage (Yes / No)					YES				
iii) Road (Yes / No)					YES				
iv) Storm water drain (Yes / N	lo)				YES				
v) External Electrification (Ye	s / No)				YES				
vi) Solid waste management	(Yes / No)				YES				
vii) Any other, Specify)									
viii) In case, any infrastructur	re has not	ot							
been proposed, reason there	of				•••••				

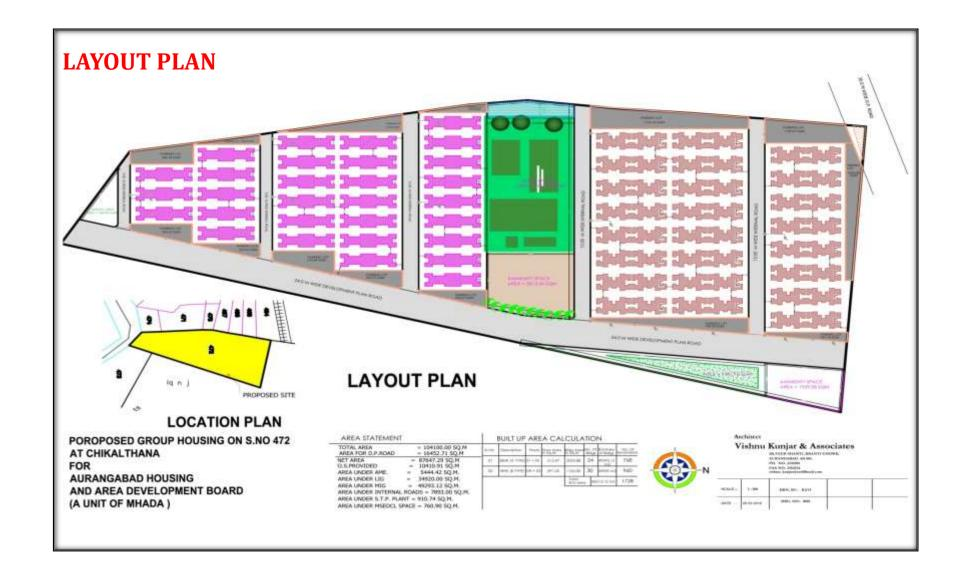
CONSTRUCTION OF 960 EWS, 768 MIG T/S ON S.NO 472 AT CHIKALTHANA DIST.-AURANGABAD (MARATHWADA REGION)

DPR 7

SITE LOCATION

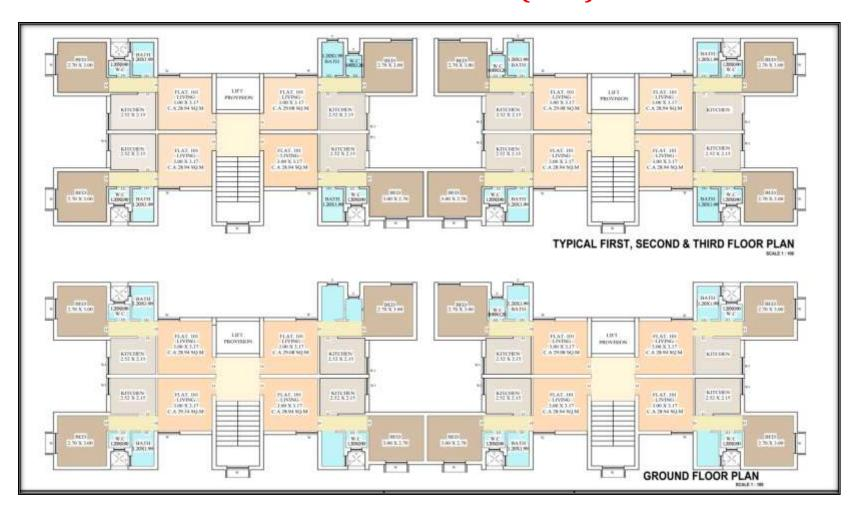


CONSTRUCTION OF 960 EWS, 768 MIG T/S ON S.NO 472 AT CHIKALTHANA DIST.-AURANGABAD



CONSTRUCTION OF 960 EWS, 768 MIG T/S ON S.NO 472 AT CHIKALTHANA DIST.-AURANGABAD

TYPICAL FLOOR PLAN (EWS)



PROJECT INFORMATION: S.No. 472, Chikalthana, Aurangabad

DPR 7

Rs. In Lakhs

		1						I/2: III Lakii3		
Name of Scheme	Name of City /		Of Dus		Pro	ject Cost	Gol Share	GoM Share	Beneficiary Share	
Impl. Agency				Housing	Infra	Others	Total			
AHP (Scheme No.3)		EWS	960	6817.66	292.36	2470.78	9580.80			
to DPR of Construction of 960	Aurangabad	LIG								
EWS t/s & 768 MIG = 1728 Houses at	1	MIG	768	8512.99	412.69	2594.31	11520.00	1440.00	960.00	7180.80
S.No.472 Chikhalthana	MHADA	HIG								
Aurangabad		Total	1728	15330.65	705.05	5065.09	21100.80			

PROJECT INFORMATION

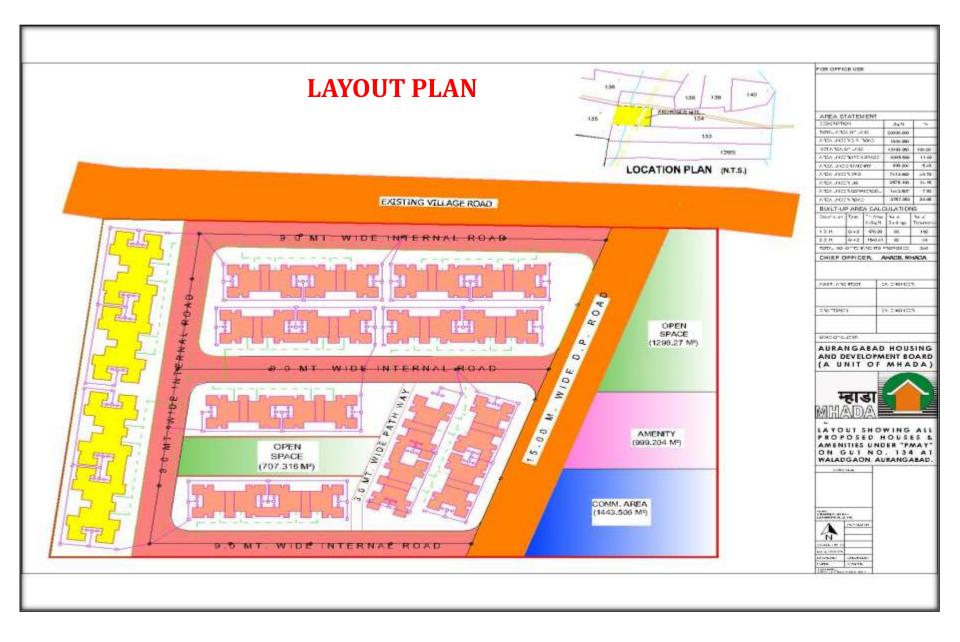
Carpet Area sq.mt. Of EWS	28.94	Tentati	ve Sale Price	Per Unit		9.98				
Area of Land:				10.41 Ha.						
Ownership of Land:				GOM						
Reservation on Land:		Residential								
No. of EWS beneficiaries cov	ered in the	Gen	SC	ST	OBC	Other	Total			
project:		490	106	58		306	960			
Whether the provisions of Civi	c infrastructure	nfrastructure has been made as per applicable State norms/ CPHEEO norms/ IS code /								
NBC?										
i) Water Supply (Yes / No)			YES							
ii) Sewerage (Yes / No)					YES					
iii) Road (Yes / No)					YES					
iv) Storm water drain (Yes / No))				YES					
v) External Electrification (Yes	/ No)				YES					
vi) Solid waste management (\	res / No)				YES					
vii) Any other, Specify)		•								
viii) In case, any infrastructure	ure has not been									
proposed, reason thereof										

CONSTRUCTION OF 192 T/S EWS , 48 LIG ON S.NO 134 AT WALADGAON DIST.-AURANGABAD DPR 8

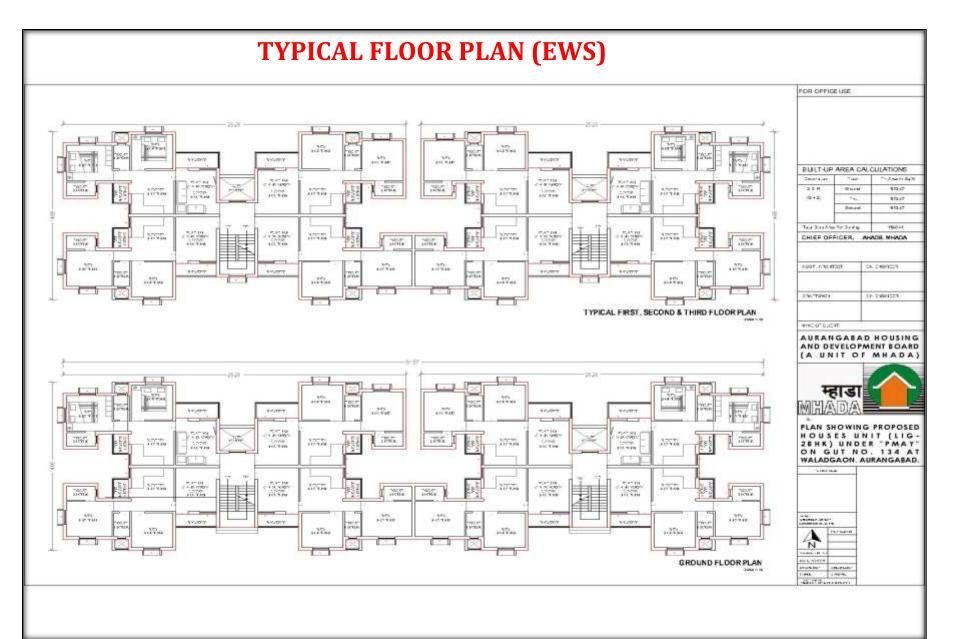
SITE LOCATION



CONSTRUCTION OF 192 T/S EWS, 48 LIG ON S.NO 134 AT WALADGAON DIST.-AURANGABAD



CONSTRUCTION OF 192 T/S EWS, 48 LIG ON S.NO 134 AT WALADGAON DIST.-AURANGABAD



PROJECT INFORMATION: G.No. 134 Waladgaon, Aurangabad DPR 8

Rs. In Lakhs

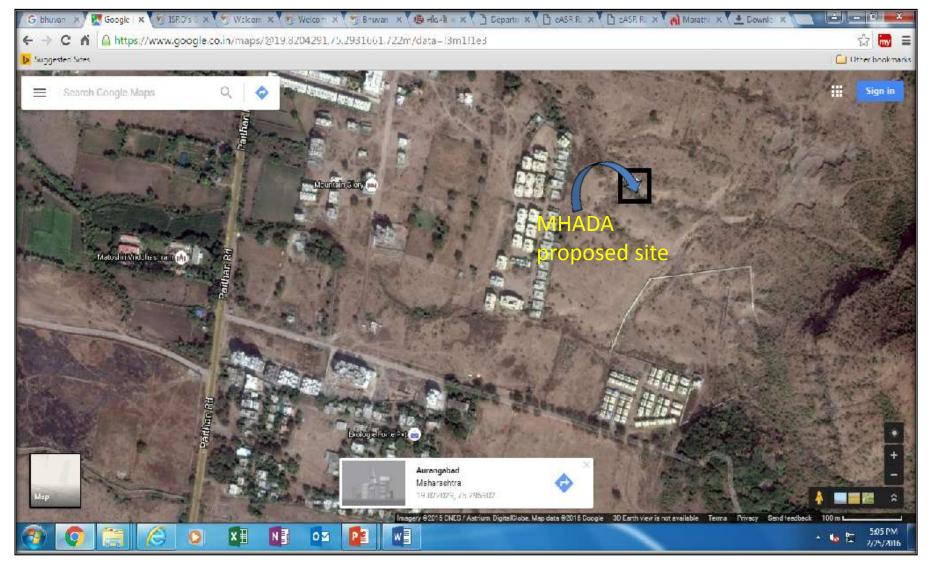
Name of Scheme	Name of City	No. Of Dus			Pro	ject Cost	Gol Share	GoM Share	Beneficiary Share	
Impl. Agency				Housing	Infra	Others	Total			
AHP (Scheme No.3) to		EWS	192	1440.56	154.21	318.74	1913.51			
DPR of Construction of	Aurangabad	LIG	48	490.80	53.52	79.68	624.00	288.00	192.00	1432.32
192 EWS t/s & 48 LIG = 240 Houses at		MIG								
G.No.134 Waladgoan,	MHADA	HIG								
Aurangabad		Total	240	1931.36	207.73	398.42	2537.51			

PROJECT INFORMATION

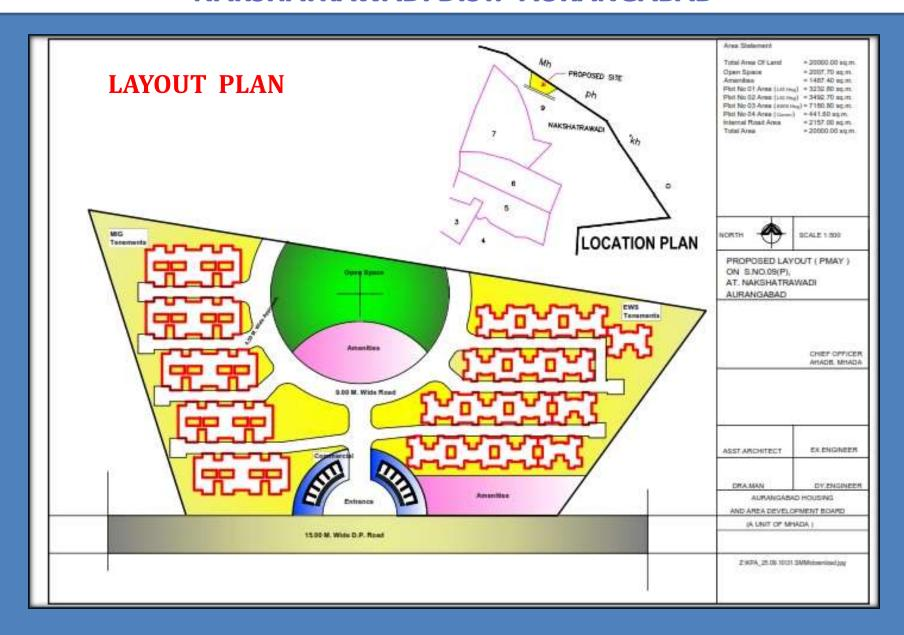
Carpet Area sq.mt. Of EWS	28.94	Tentativ	e Sale Pric	ce Per Unit		9.96				
Area of Land:				2.0 Ha.						
Ownership of Land:				GOM						
Reservation on Land:		R Zone								
No. of EWS beneficiaries cove	ered in the	Gen	SC	ST	OBC	Other	Total			
project:		98	21	12		61	192			
Whether the provisions of Civ	vic infrastructure	has been	made as p	er applicable	State norn	ns/ CPHEEO norm	ns/ IS code			
/ NBC?										
i) Water Supply (Yes / No)		YES								
ii) Sewerage (Yes / No)					YES					
iii) Road (Yes / No)					YES					
iv) Storm water drain (Yes / N	(o)				YES					
v) External Electrification (Ye	s / No)				YES					
vi) Solid waste management	(Yes / No)				YES					
vii) Any other, Specify)										
viii) In case, any infrastructur										
proposed, reason thereof					•••••					

CONSTRUCTION OF 240 EWS, 160 MIG T/S AT S.NO 09 AT. NAKSHATRAWADI DIST.- AURANGABAD DPR 9

SITE LOCATION



CONSTRUCTION OF 240 EWS, 160 MIG T/S AT S.NO 09 AT. NAKSHATRAWADI DIST.- AURANGABAD



CONSTRUCTION OF 240 EWS, 160 MIG T/S AT S.NO 09 AT. NAKSHATRAWADI DIST.- AURANGABAD

TYPICAL FLOOR PLAN (EWS)



PROJECT INFORMATION: G.No. 9 Nakshatrawadi, Aurangabad DPR 9

Rs. In Lakhs

	Name of City				Dua!	at Cast				Beneficiary
Name of Scheme	'			Proje	ect Cost		Gol Share	GoM Share	Share	
Impl. Agend				Housing	Infra	Others	Total			
AHP (Scheme No.3) to DPR of		EWS	240	1623.70	126.20	595.92	2345.82			
Construction of 240	Aurangabad _ / MHADA	LIG						360.00	240.00	1744.80
EWS t/s & 160 MIG = 400 Houses at		MIG	160	1842.76	140.10	417.14	1982.86			
G.No.9		HIG								
Nakshatrawadi, Aurangabad		Total	400	3466.46	266.30	1013.06	4745.82			

PROJECT INFORMATION

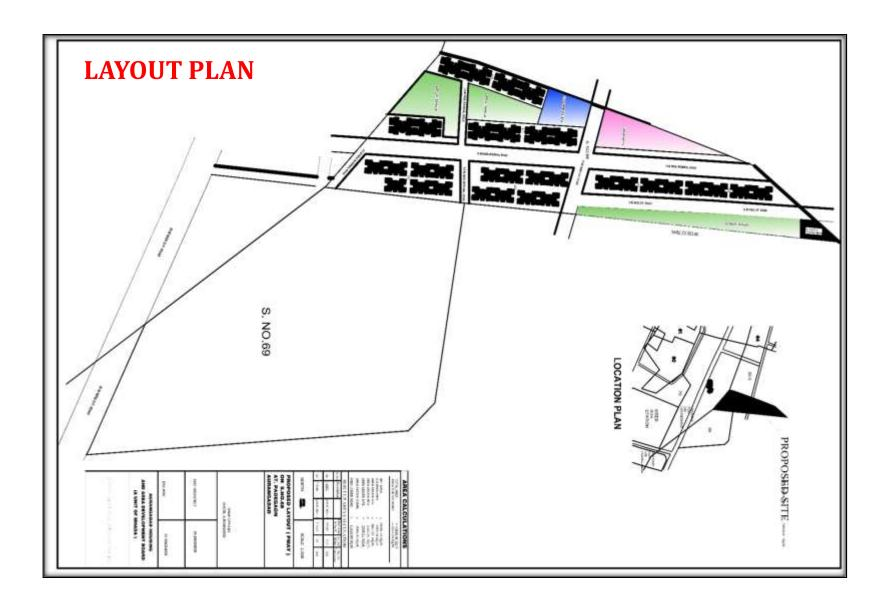
Carpet Area sq.mt. Of	28.6	Tentativ	e Sale Pric	e Per Unit		9.77				
Area of Land:		2.0 Ha.								
Ownership of Land:		GOM								
Reservation on Land:		Residential Zone								
No. of EWS beneficiaries	covered in	Gen	SC	ST	OBC	Other	Total			
the project:		122	26	14		78	240			
Whether the provisions of	Civic infrastruc	ivic infrastructure has been made as per applicable State norms/ CPHEEO								
norms/ IS code / NBC?										
i) Water Supply (Yes / No)			YES							
ii) Sewerage (Yes / No)					YES					
iii) Road (Yes / No)					YES					
iv) Storm water drain (Yes	/ No)				YES					
v) External Electrification	(Yes / No)				YES					
vi) Solid waste manageme	ent (Yes / No)				YES					
vii) Any other, Specify)										
viii) In case, any infrastruc										
been proposed, reason the	ereof									

CONSTRUCTION OF 368 EWS , 160 LIG T/S ON S.NO 68 AT PADEGOAN DIST.-AURANGABAD DPR 10

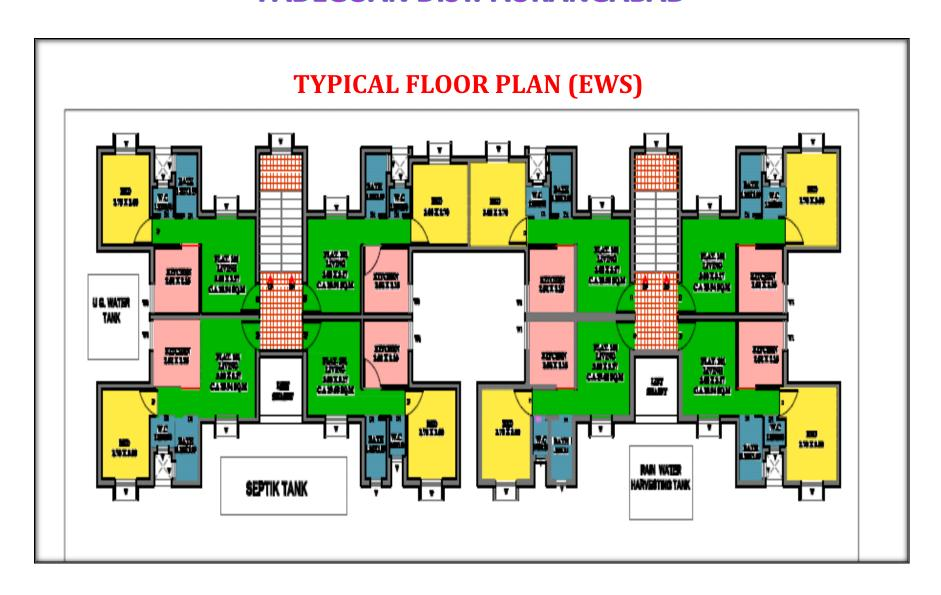
SITE LOCATION



CONSTRUCTION OF 368 EWS, 160 LIG T/S ON S.NO 68 AT PADEGOAN DIST.-AURANGABAD



CONSTRUCTION OF 368 EWS , 160 LIG T/S ON S.NO 68 AT PADEGOAN DIST.-AURANGABAD



Rs. In Lakhs

DPR 10

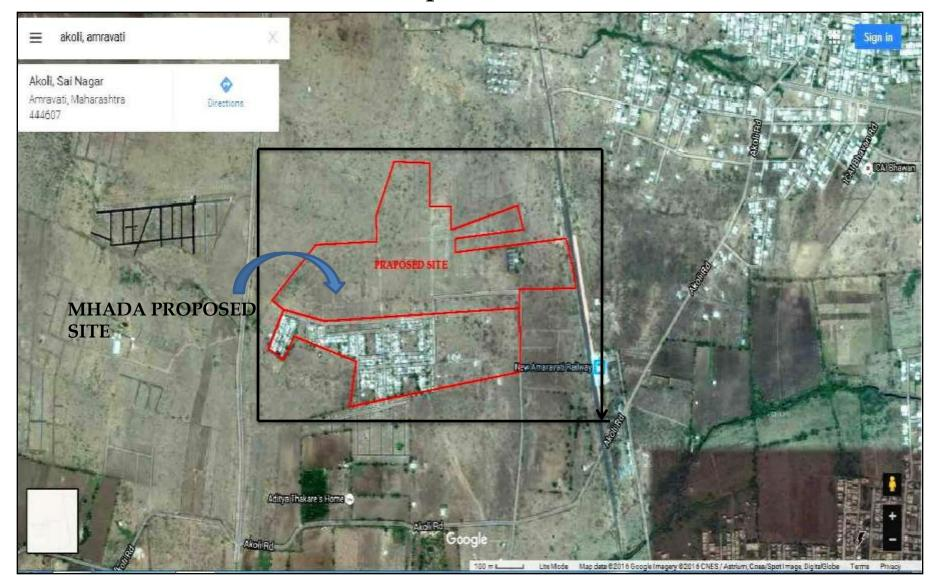
			No in Earth								
Name of Scheme	Name of City	No. Of Dus			Proj	ect Cost		Gol Share	GoM Share	Beneficiary Share	
	Impl. Agency			Housing	Infra	Others	Total	5.14.16			
		EWS	368	2963.52	253.08	437.64	3654.24				
AHP (Scheme No.3) to DPR of Construction of	Aurangabad	LIG	160	1779.69	110.03	190.28	2080.00		368.00	2734.24	
368 EWS t/s& 160 LIG =		MIG						552.00			
528 Houses at Padegoan G.No.68 Aurangabad.	an MHADA	HIG									
0		Total	528	4743.21	363.11	627.92	5734.24				

PROJECT INFORMATION

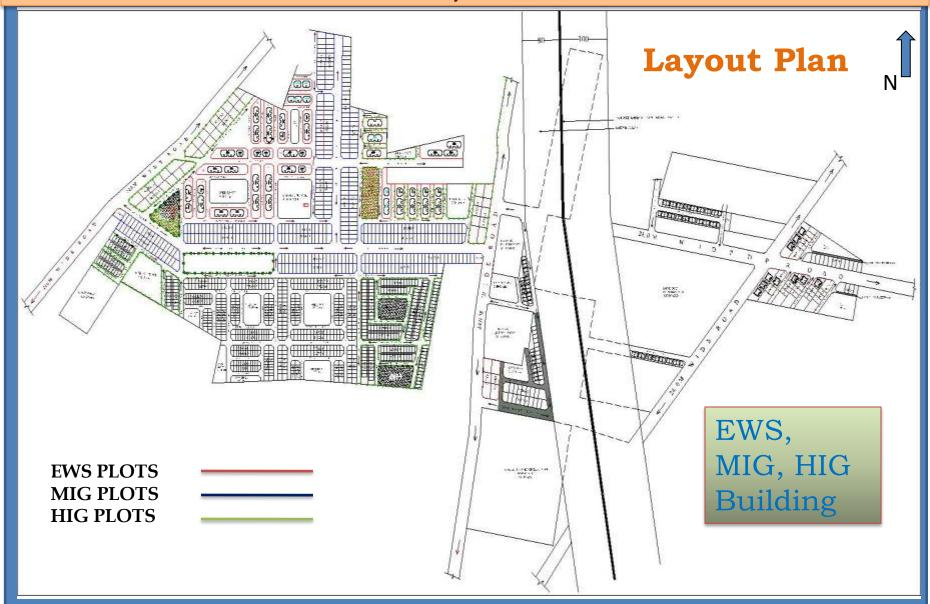
Carpet Area sq.mt. Of EWS	28.94	Tentativ	e Sale Pric	e Per Unit		9.93				
Area of Land:				4.38 Ha.						
Ownership of Land:				GOM						
Reservation on Land:		Residential Zone								
No. of EWS beneficiaries cover	ed in the	Gen	SC	ST	OBC	Other	Total			
project:		188	40	22		118	368			
Whether the provisions of Civic code / NBC?	infrastructure h	nas been m	nade as pe	r applicable	State norm	s/ CPHEEO no	rms/IS			
i) Water Supply (Yes / No)		YES								
ii) Sewerage (Yes / No)					YES					
iii) Road (Yes / No)					YES					
iv) Storm water drain (Yes / No)				YES					
v) External Electrification (Yes	/ No)				YES					
vi) Solid waste management (Y	es / No)				YES					
vii) Any other, Specify)										
viii) In case, any infrastructure proposed, reason thereof	has not been									

Construction of 898 EWS, 436 MIG, 122 HIG Tenements at Akoli, Amravati. DPR 11

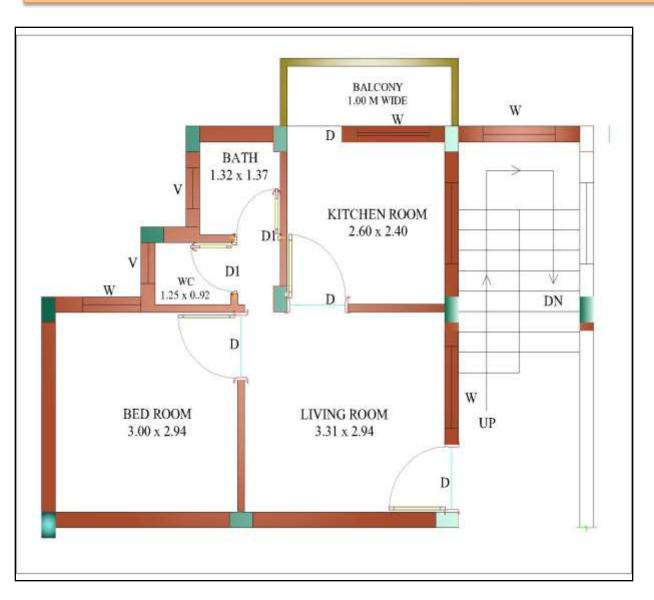
Proposed site



Construction of 898 EWS, 436 MIG, 122 HIG Tenements at Akoli, Amravati.



Construction of 898 EWS, 436 MIG, 122 HIG Tenements at Akoli, Amravati.



CARPET AREA = 28.48 SQM

TYPICAL FLOOR PLAN FOR EWS

PROJECT INFORMATION: Akoli, Amravati

DPR 11

Rs. In Lakhs

	HALLIN EALINA									
Name of Scheme	Name of City / Impl. Agency	No. Of Dus		Handas	ct Cost	Gol Share	GoM Share	Beneficiary Share		
				Housing	Infra	Others	Total			
AHP (Scheme No.3)		EWS	898	6459.55	577.1	1782.85	8819.5			
to DPR of	Amravati	LIG								
Construction of 898	Aiiiiavati	LIU						in		
EWS, 436 MIG & 122		MIG	436	6160.36	2699.21	1210.56	10070.13	1347.00	898.00	6339.88
,	MHADA	HIG	122	2725.66	645.62	1027.82	4399.1			
HIG = 1456 Housesat		טוח	122	2123.00	043.02	1021.02	4377.1	i		
Akoli,		Total	1456	15345.57	3921.93	4021.23	23288.73			

PROJECT INFORMATION

Carpet Area sq.mt. Of EWS	rpet Area sq.mt. Of EWS 28.48		ve Sale Prio	ce Per Unit	9.56 Lakhs					
Area of Land:		19.68 Ha.								
Ownership of Land:		MHADA								
Reservation on Land:	Residential Zone									
No. of EWS beneficiaries covered in		Gen	SC	ST	OBC	Other	Total			
the project:		466	102	56		274	898			
Whether the provisions of Civic infrastructure has been made as per applicable State norms/ CPHEEO norms/ IS										
code / NBC?										
i) Water Supply (Yes / No)	YES									
ii) Sewerage (Yes / No)	YES									
iii) Road (Yes / No)	YES									
iv) Storm water drain (Yes / N	YES									
v) External Electrification (Ye	YES									
vi) Solid waste management	YES									
vii) Any other, Specify)										
viii) In case, any infrastructur										
been proposed, reason there	******									

Construction of 304EWS, 108 MIG, Tenements At S.No. 53 Badnera Amravati

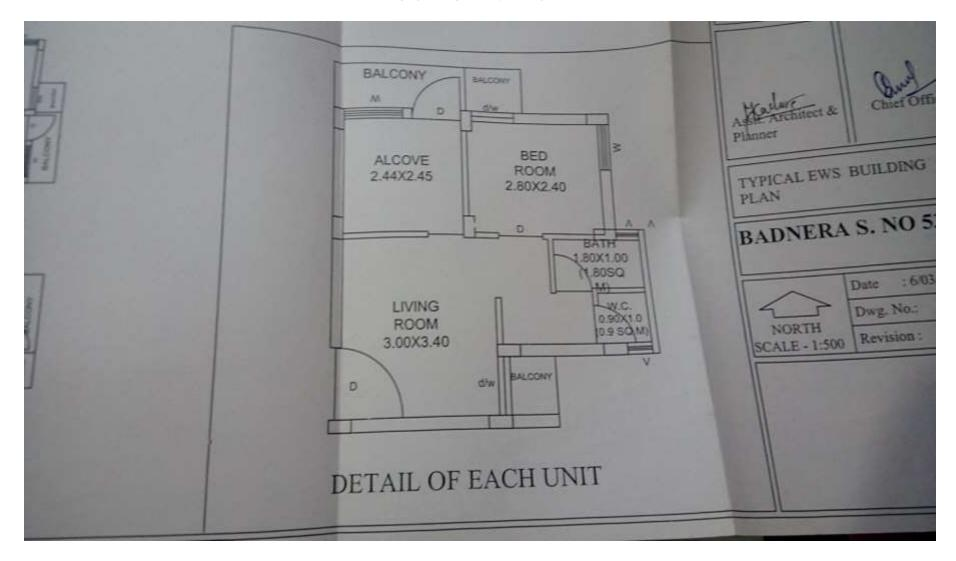
Badnera is underAmravatiMunicipalCorporation

DP, Land Is
Partially Affected
By Reservation
For Institution
Purpose & Road

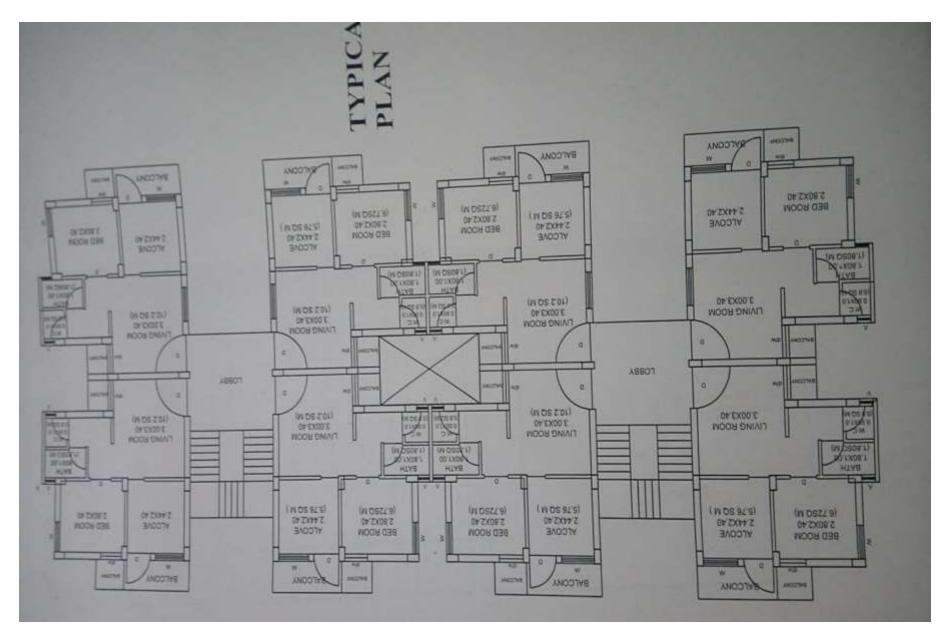


Construction of 304EWS, 108 MIG, Tenements At S.No. 53 Badnera Amravati

Block Unit Plan



Construction of 304EWS, 108 MIG, Tenements At S.No. 53 Badnera Amravati



Rs. In Lakhs

								I/2: III Fal/II		
Name of Scheme	Name of City /	No. Of	f Dus	Project Cost			Gol Share	GoM Share	Beneficiary Share	
	Impl. Agency			Housing	Infra	Others	Total			
AHP (Scheme No.3)		EWS	304	1744.11	249.58	592.50	2586.19			
to DPR of Construction of 304	Amravati	LIG								
EWS + 108 MIG =	/	MIG	108	1263.28	126.40	165.09	1554.77	456.00	304.00	1826.19
412 Houses at S. No.53 Badnera Dist	MHADA	HIG								
Amravati		Total	412	3007.39	375.98	757.59	4140.96			

PROJECT INFORMATION

Carpet Area sq.mt. Of EWS	28.48	Tentativ	e Sale Prid	ce Per Unit	_	8.51			
Area of Land:				3.64 Ha.					
Ownership of Land:		MHADA							
Reservation on Land:			Re	esidential Zor	ne				
No. of EWS beneficiaries co	overed in the	Gen	SC	ST	OBC	Other	Total		
project:		152	34	18		100	304		
Whether the provisions of Ci	vic infrastructu	ire has be	en made a	s per applica	ble State no	orms/ CPHEE	O norms/		
IS code / NBC?									
i) Water Supply (Yes / No)			YES						
ii) Sewerage (Yes / No)		YES							
iii) Road (Yes / No)				Υ	ES				
iv) Storm water drain (Yes / I	No)			Υ	ES				
v) External Electrification (Ye	es / No)			Υ	ES				
vi) Solid waste management	(Yes / No)			Υ	ES				
vii) Any other, Specify)									
viii) In case, any infrastructu	re has not								
been proposed, reason there	of								

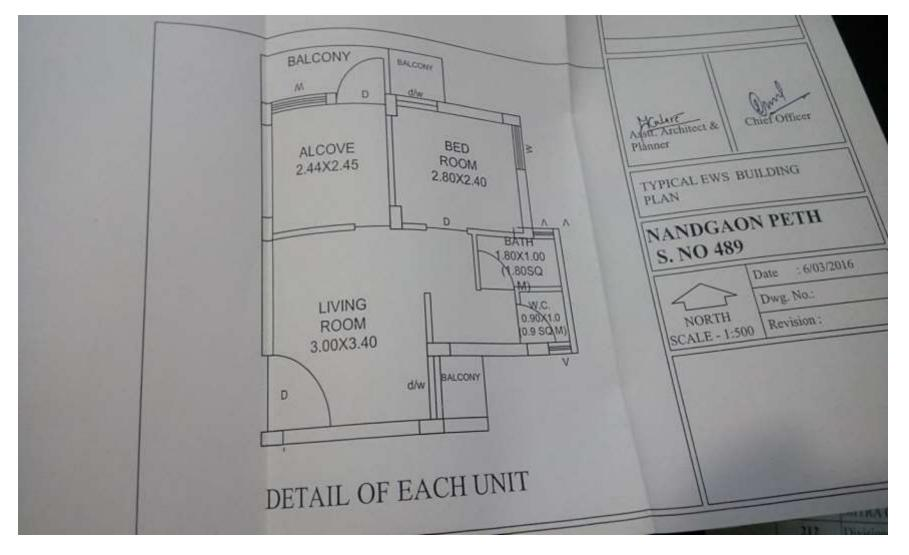
Construction of 312 EWS, Tenements At S.No. 489 Nandgaon Peth, Amravati DPR 13

- Nandgaon Peth is under AmravatiMunicipalCorporetion
- As Per Proposed DP,
 Land Is Partially
 Affected By
 Reservation For
 Institution Purpose
 & Road

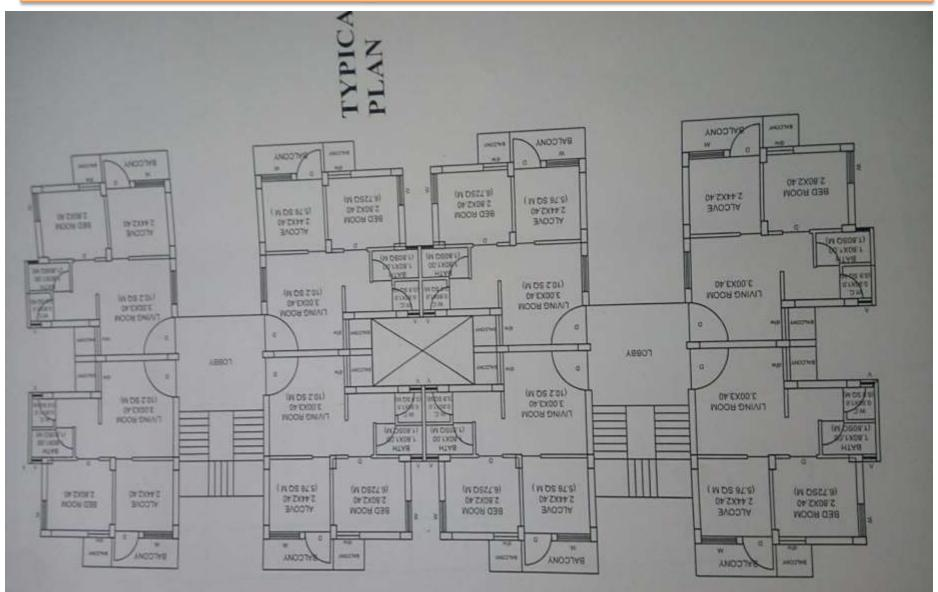


Construction of 312 EWS, Tenements At S.No. 489 Nandgaon Peth, Amravati

Plans



Construction of 312 EWS, Tenements At S.No. 489 Nandgaon Peth, Amravati



PROJECT INFORMATION: S.No. 489 Nandgaon peth Dist Amravati DPR 13

Rs. In Lakhs

Name of Scheme	Name of City / Impl. Agency	No. C)f Dus	Housing	ect Cost Others	Gol Share	GoM Share	Beneficiary Share			
AHP (Scheme No.3)		EWS	312	1790.00	358.01	357.35	2505.36				
to DPR of	Amravati	LIG						468.00	312.00	1725.36	
Construction of 312 EWS at S.No.489		MIG									
Nandgaon Peth Dist.	MHADA	HIG									
Amravati		Total	312	1790.00	358.01	357.35	2505.36				

PROJECT INFORMATION

Carpet Area sq.mt. Of EWS	28.48	Tentati	ve Sale Pri	ce Per Unit		8.03			
Area of Land:		1.83 Ha.							
Ownership of Land:		GOM							
Reservation on Land:			Re	sidential Zone					
No. of EWS beneficiaries cov	vered in the	Gen	SC	ST	OBC	Other	Total		
project:		156	34	19		103	312		
Whether the provisions of C	ivic infrastructu	ire has bee	en made as	s per applicabl	e State nor	ms/ CPHEE(norms/		
IS code / NBC?									
i) Water Supply (Yes / No)				YE	:S				
ii) Sewerage (Yes / No)				YE	S				
iii) Road (Yes / No)				YE	S				
iv) Storm water drain (Yes /	No)			YE	S				
v) External Electrification (Ye	es / No)			YE	:S				
vi) Solid waste management	(Yes / No)			YE	:S				
vii) Any other, Specify)									
viii) In case, any infrastructu	ire has not								
been proposed, reason there	eof				•••				

Construction of 268 EWS, 20 MIG & 16 HIG at S.No.52/A, 53/2, 3,4,5 Buldhana DPR 14

☐ The Proposed Site is at Buldana

- ☐ The proposed site is adjoining to Buldana- malkapur state highwy.
- ☐ Board have own land total 3.93 Hactare in Mouje- Buldana, Tq- Bandana Dist- Buldana
- ☐ The Plotable Area proposed is 19625.07 sq.m

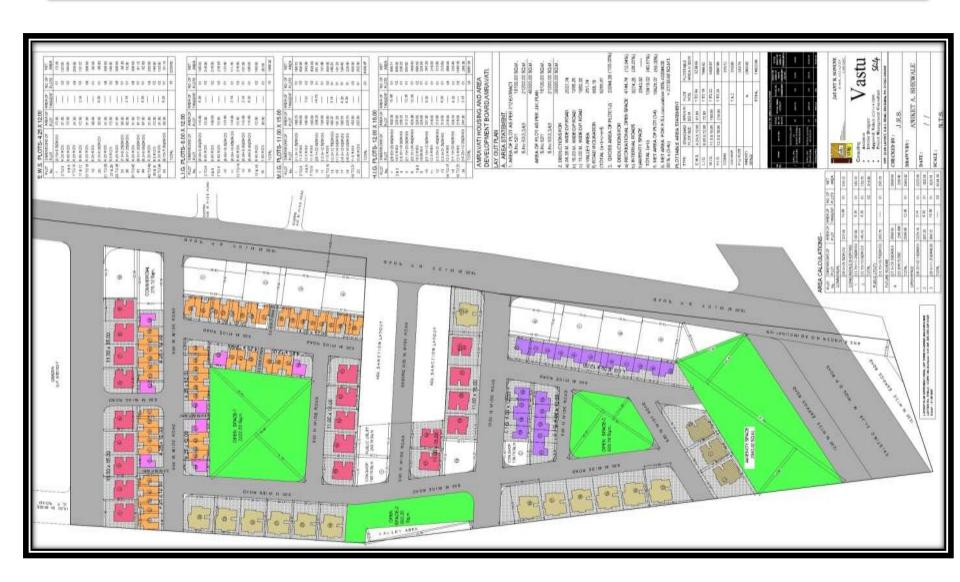


Construction of 268 EWS, 20 MIG & 16 HIG at S.No.52/A, 53/2, 3,4,5 Buldhana

Proposed site

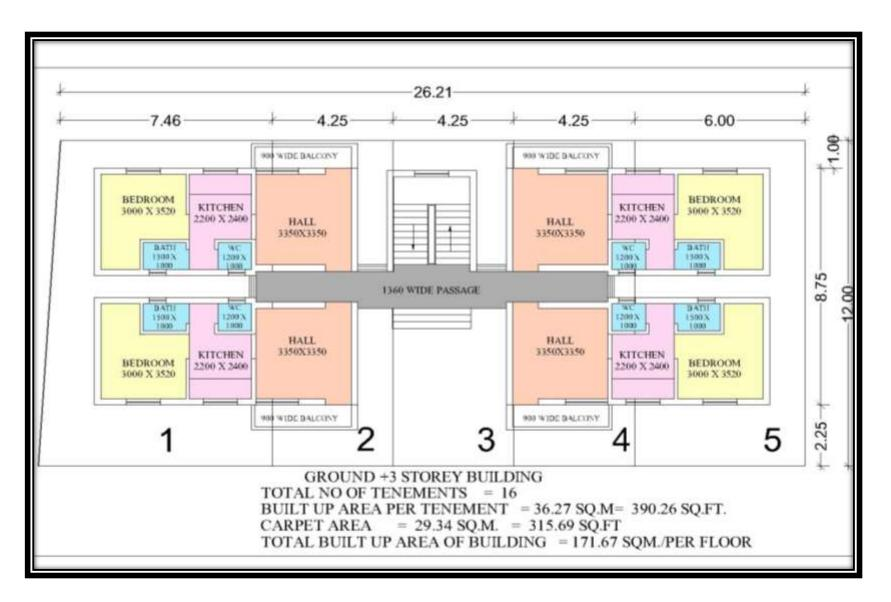


Construction of 268 EWS, 20 MIG & 16 HIG at S.No.52/A, 53/2, 3,4,5 Buldhana



Layout plan

Construction of 268 EWS, 20 MIG & 16 HIG at S.No.52/A, 53/2, 3,4,5 Buldhana



E.W.S. PLAN

Rs. In Lakhs

Name of Scheme	Name of City Jame of Scheme / No. Of Dus					Project Cost					
Ivallie of Julietile	Impl. Agency	140. 0	n Dus	Housing	Infra	Others	Total	Share	Share	ry Share	
AHP (Scheme No.3) to		EWS	268	1666.57	50.86	800.33	2517.76				
DPR of Construction of 268 EWS, 20 MIG & 16		Amravati	LIG								
HIG = 304 Houses at	1	MIG	MIG 20 289.8	200.02	202.47	424.07	007.26	402.00	268.00	1847.76	
S.No.52/A, 53/2, 3,4,5 Buldhana Dist	MHADA	HIG		289.82	203.47	434.07	927.36				
Buldhana		Total	304	1956.39	254.33	1234.40	3445.12				

PROJECT INFORMATION

Carpet Area sq.mt. Of EWS	29.34	Tentati	ve Sale Pri	ce Per Unit		9.4			
Area of Land:		3.93 Ha.							
Ownership of Land:		MHADA							
Reservation on Land:			R	esidential Zoi	ne				
No. of EWS beneficiaries covere	d in the	Gen	SC	ST	OBC	Other	Total		
project:		134	30	18		86	268		
Whether the provisions of Civic	infrastructure h	nas been m	ade as per	applicable St	ate norms/	CPHEEO norms	s/ IS code		
/ NBC?									
i) Water Supply (Yes / No)				,	YES				
ii) Sewerage (Yes / No)				,	YES				
iii) Road (Yes / No)				,	YES				
iv) Storm water drain (Yes / No)				,	YES				
v) External Electrification (Yes /	No)			,	YES				
vi) Solid waste management (Ye	es / No)			,	YES				
vii) Any other, Specify)									
viii) In case, any infrastructure h	nas not been								
proposed, reason thereof					•••••				

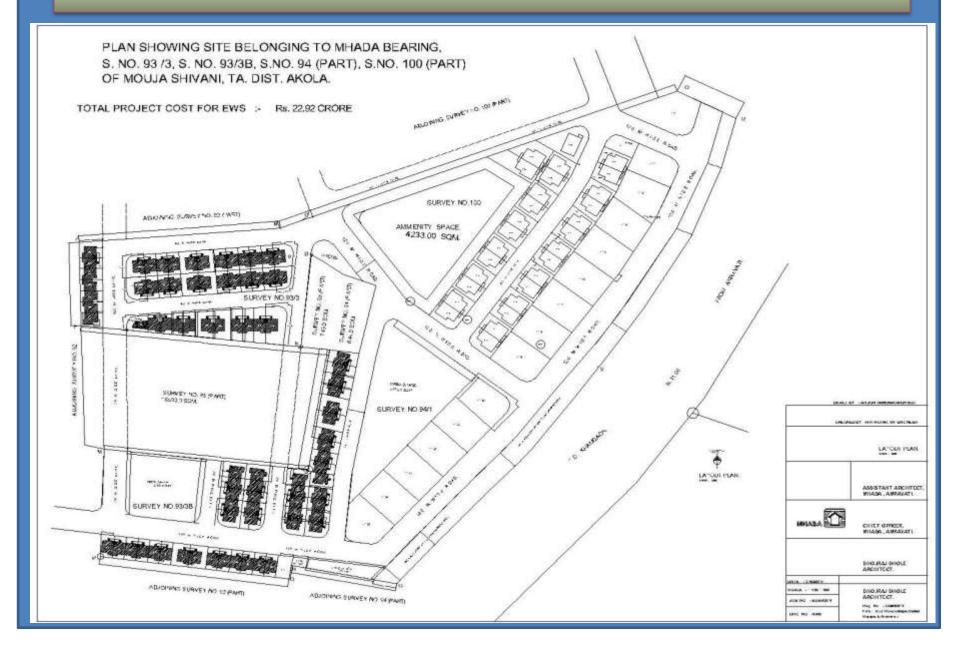
Construction of 255 EWS Type TENAMENTS at Village - Shivni, Akola. DPR 15



Google earth feet 1000 meters 300

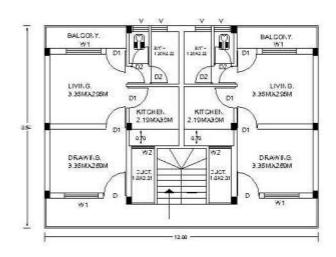
SHINNI, TX. DIST. AKOLA

LAYOUT PLAN OF SHIVNI TAL.DIST.AKOLA



Construction of 255 EWS Type TENAMENTS at Village - Shivni, Akola.

DETAIL OF EWS



NORTH

TYPICAL UPPER FLOOR PLAN.

SCALE :- 1:100

ASSISTANT ARCHITECT, MHADA, AMRAVATI.

GROUND FLOOR PLAN.

SCALE:-1:100

BUILT UP AREA OF SINGLE TENAMENT: 38.50 SQM.
CARPET AREA OF SINGLE TENAMENT: 30.00 SQM.

PROPOSED BUILDING PLAN FOR E.W.S. HOUSING SCHEME, FOR, MHADA AT SHIVANI, AKOLA.

CHIEF OFFICER, MHADA, AMRAVATI.

DATE :- 27/02/2016	
SCALE :-1:100	BHOJRAJ DHOLE ARCHITECT.
JOB NO. :- BD/97/2014	Reg. No. :- CA/83/7813
DRG. NO. :- 97/11	First floor Ramashripad Sankul Rajapeth, Amravati.

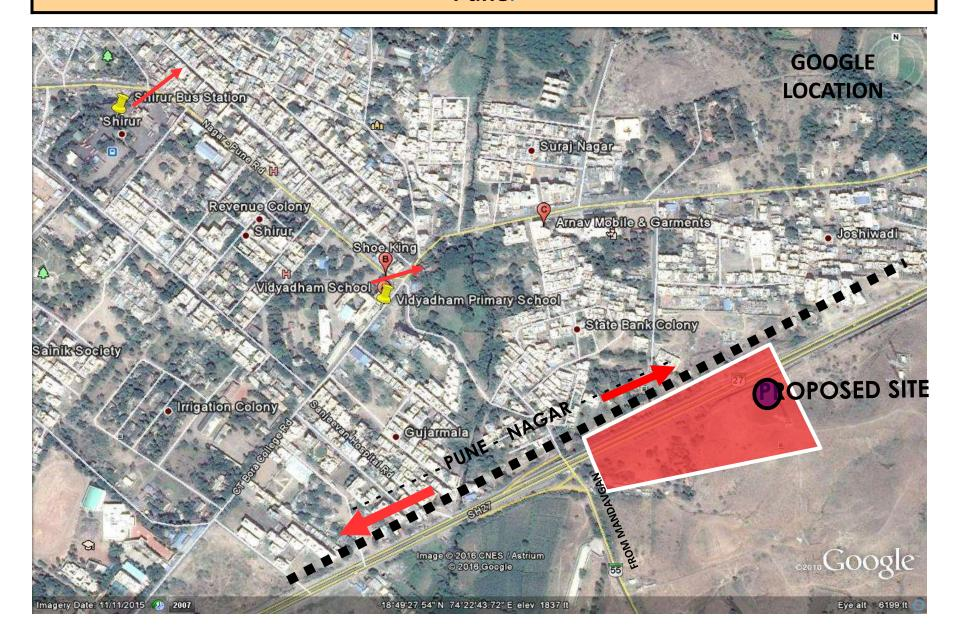
Rs. In Lakhs

Name of Scheme	Name of City	City / No. Of Dus Impl. Housing Infra Others Total		Gol	GoM	Beneficiary				
Name of Scheme	Impl. Agency			Total	Share	Share	Share			
AHP (Scheme No.3) to		EWS	255	1702.84	260.37	329.24	2292.45			
DPR of Construction of 255 EWS at	Akola	LIG								
S.No.193/3, 193/3B,	1	MIG						382.50	255.00	1654.95
194,100 gram Panchayat Shivani, Dist	MHADA	HIG								
Akola.		Total	255	1702.84	260.37	329.24	2292.45			

PROJECT INFORMATION

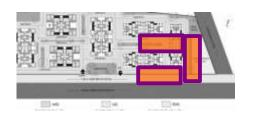
Carpet Area sq.mt. Of EWS	30	Tentative Sale Price Per Unit 8.99						
Area of Land:		4.53 Ha.						
Ownership of Land:		MHADA						
Reservation on Land:			R	Residential Zone				
No. of EWS beneficiaries cove	ered in the	Gen	SC	ST	OBC	Other	Total	
project:		128	28	15		84	255	
Whether the provisions of Civ	vic infrastructur	e has beer	made as	per applicable Sta	ate norms/	CPHEEO noi	ms/IS	
code / NBC?								
i) Water Supply (Yes / No)				YES				
ii) Sewerage (Yes / No)				YES				
iii) Road (Yes / No)				YES				
iv) Storm water drain (Yes / N	lo)			YES				
v) External Electrification (Ye	s / No)			YES				
vi) Solid waste management	(Yes / No)			YES				
vii) Any other, Specify)								
viii) In case, any infrastructur	e has not been	has not been						
proposed, reason thereof								

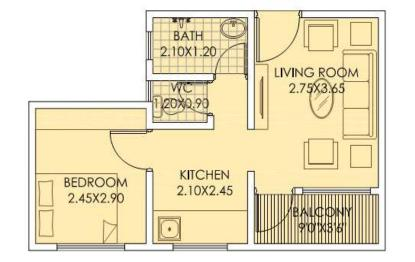
Construction of 168 EWS, 112 LIG, & 56 MIG Ts at S. No. 308 pt Shirur, District – Pune. DPR 22





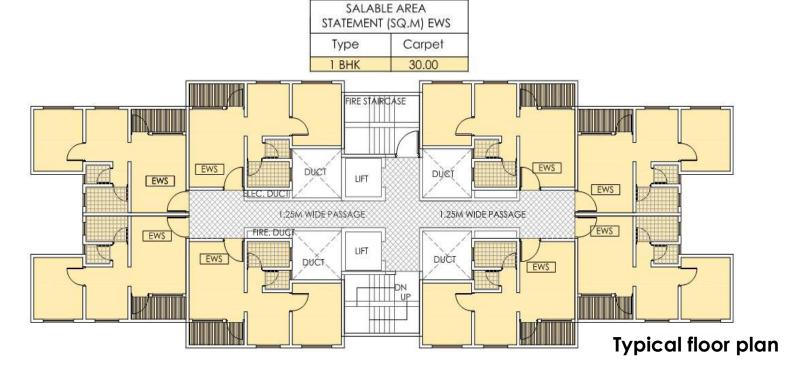
Construction of 168 EWS, 112 LIG, & 56 MIG Ts at S. No. 308 pt Shirur, District – Pune.





UNIT PLAN EWS

Unit plan



Construction of 168 EWS, 112 LIG, & 56 MIG Ts at S. No. 308 pt Shirur, District – Pune.

PROJECT INFORMATION: Gat no. 308(pt), shirur, Dist Pune

Rs. In Lakhs

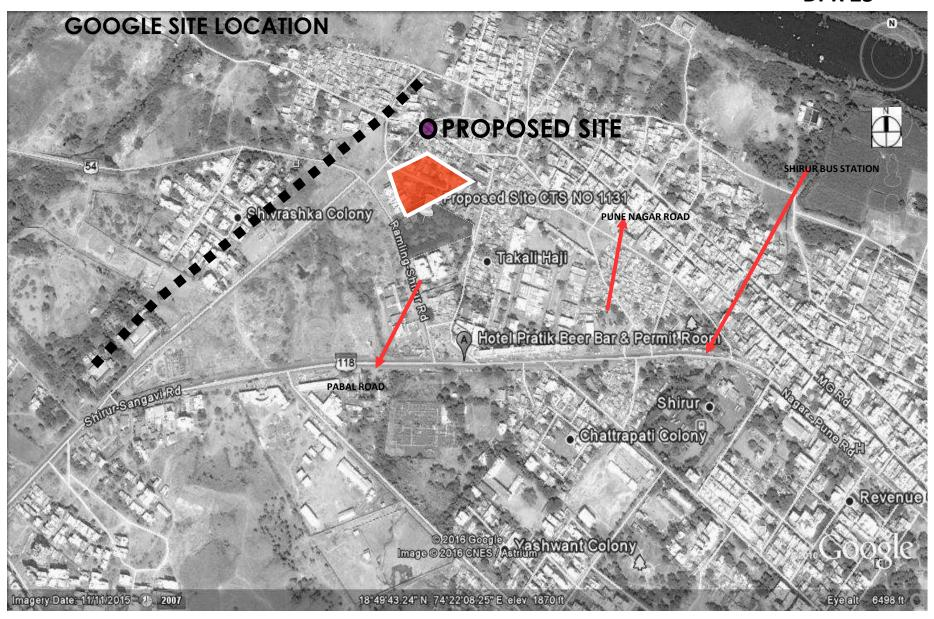
		_		TOTTI EGINTS								
Name of Scheme	Name of City / Impl. Agency	No. C)f Dus		Project	: Cost		Gol Share	GoM Share	Beneficiary Share		
illiph Agency				Housing	Infra	Others	Total					
AHP (Scheme No.3) to		EWS	168	1122.42	68.92	446.44	1637.78					
DPR of construction of	סויום	LIG	112	1040.78	64.38	414.61	1519.77					
168 EWS, 112LIG, 56 MIG houses Gat		1		1	MIG	56	801.81	49.93	389.34	1241.08	252.00	168.00
No.308(pt), Shirur,	MHADA	HIG	0	0	0	0	0					
Dist. Pune.		Total	336	2965.01	183.23	1250.39	4398.63					

PROJECT INFORMATION

30	Tentative	Sale Pric	o Dar Unit		0.75					
Tentative sale i fice i ei sinc										
1.00 ha										
	GOM									
		Re	sidential							
overed in the	Gen	SC	ST	OBC	Other	Total				
	84	17	10	0	57	168				
vic infrastructure	has been	made as	per applicat	ole State no	rms/ CPHE	EO				
	Yes									
	Yes									
			Υ	es						
No)	Yes									
es / No)	Yes									
vi) Solid waste management (Yes / No)				Yes						
vii) Any other, Specify)				Rain water harvesting,STP						
\ \ \ \ \ \ \ \ \ \ \ \ \ \ \ \ \ \ \	vic infrastructure lo) s / No)	lo) s / No)	rered in the Gen SC 84 17 vic infrastructure has been made as placed by the structure of t	Residential vered in the Gen SC ST 84 17 10 vic infrastructure has been made as per applicate Y Y Io) S / No) (Yes / No) Y (Yes / No)	Residential vered in the Gen SC ST OBC 84 17 10 0 vic infrastructure has been made as per applicable State no Yes Yes Yes Yes Io) Yes Yes Yes Yes Yes Yes Yes Ye	GOM Residential vered in the Gen SC ST OBC Other 84 17 10 0 57 vic infrastructure has been made as per applicable State norms/ CPHE Yes Yes Yes Yes Yes (Yes / No) Yes (Yes / No) Yes				

Construction of 224 EWS, 140 LIG, & 56 MIG Ts at S. No. 1131 pt Shirur, District – Pune.

DPR 23



LAYOUT and UNIT PLANS

EWS Unit plan Carpet Area = 29.93 Sq.Mt







Construction of 224 EWS, 140 LIG, & 56 MIG Ts at S. No. 1131 pt Shirur, District – Pune.

DPR 23

PROJECT INFORMATION: Gat no. 1131(pt) Shirur Pune

Rs. In Lakhs

Name of Scheme	Name of City / Impl. Agency	No. Of Dus			Proj	ect Cost		Gol Share	GoM Share	Beneficiary Share
				Housing	Infra	Others	Total			
AHP (Scheme No.3) to		EWS	224	1469.90	78.43	582.03	2130.36			
DPR of construction of	PMR	LIG	140	1310.05	70.52	203.50	1584.07			
224 EWS, 140 LIG, 56		MIG	56	741.53	40.03	358.01	1139.57	336.00	224.00	1570.36
MIG houses Gat No.1131(pt), Shirur,	MHADA	HIG	0	0.00	0.00	0.00	0.00			
Dist. Pune.		Total	420	3521.48	188.98	1143.54	4854.00			

PROJECT INFORMATION

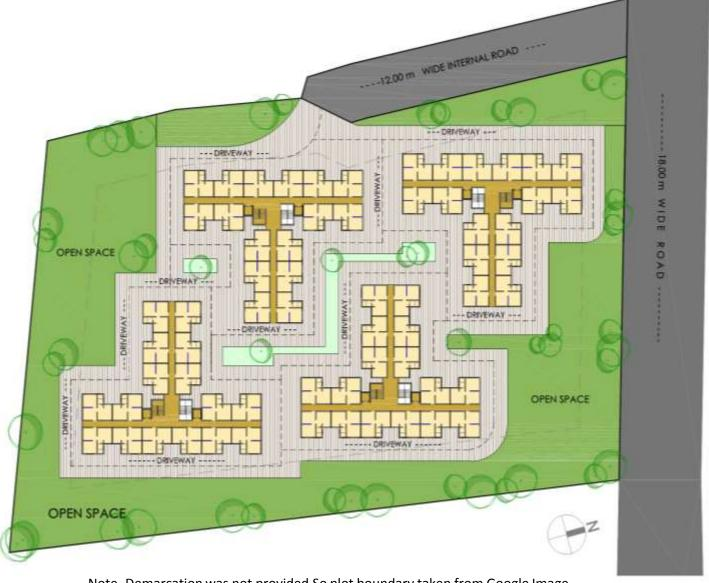
29.93 Tentative Sale Price Per Unit 9.51											
1.00 ha											
GOM											
Residential											
No. of EWS beneficiaries covered in the			ST	OBC	Other	Total					
project:			13	0	74	224					
Whether the provisions of Civic infrastructure has been made as per applicable State norms/ CPHEEO norms/ IS											
code / NBC?											
i) Water Supply (Yes / No)			Yes								
ii) Sewerage (Yes / No)			Yes								
iii) Road (Yes / No)				Yes							
iv) Storm water drain (Yes / No)			Yes								
v) External Electrification (Yes / No)			Yes								
vi) Solid waste management (Yes / No)			Yes								
vii) Any other, Specify)			Rain water harvesting,STP								
	ered in the infrastructure ha	ered in the Gen 112 c infrastructure has been ma / No)	ered in the Gen SC 112 25 c infrastructure has been made as per and the second	1.00 ha GOM Residential ered in the Gen SC ST 112 25 13 c infrastructure has been made as per applicable SC infrastructure has been made as p	1.00 ha GOM Residential ered in the Gen SC ST OBC 112 25 13 0 c infrastructure has been made as per applicable State norms Yes Yes Yes Yes Yes No) Yes Yes	1.00 ha GOM Residential ered in the Gen SC ST OBC Other 112 25 13 0 74 c infrastructure has been made as per applicable State norms/ CPHEEO Yes Yes Yes Yes / No) Yes / No) Yes					

Construction of 760 EWS, Ts at S. No.12(P), Talegaon Dabhade, District-Pune.

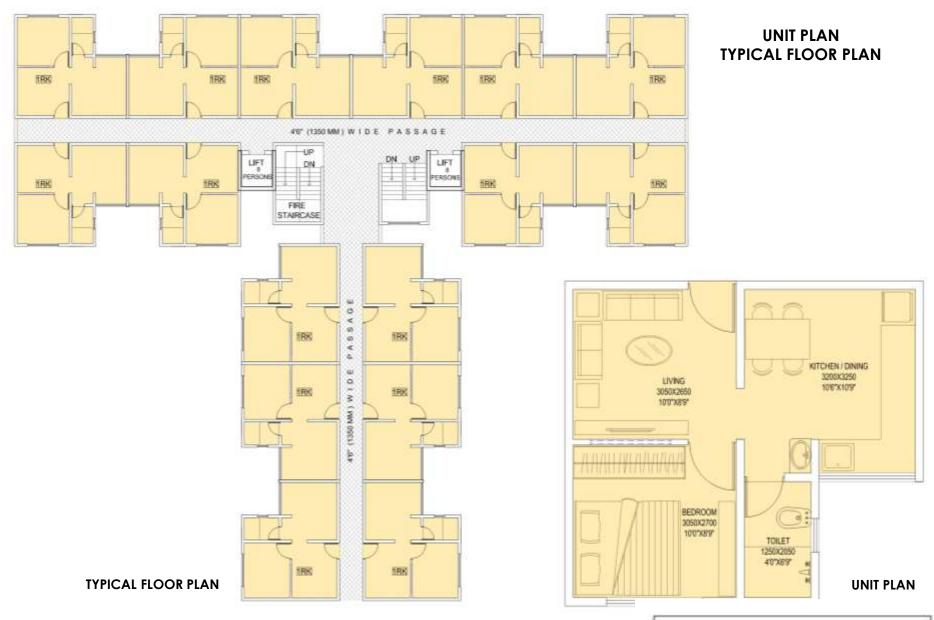


Construction of 760 EWS, Ts at S. No.12(P), Talegaon Dabhade, District- Pune.

LAYOUT PLAN



Note- Demarcation was not provided, So plot boundary taken from Google Image.



Construction of 760 EWS, Ts at S. No.12(P), Talegaon Dabhade, District- Pune.

TYPICAL 1RK(UNIT PLAN) CARPET=30.00 SQ.M.

PROJECT INFORMATION: S.no. 12(p) Talegaon, Pune

Rs. In Lakhs

Name of Scheme	Name of City / Impl. Agency	No. Of Dus		Project Cost				Gol Share	GoM Share	Beneficiary Share
	1 0 7			Housing	Infra	Others	Total			
AHP (Scheme No.3)		EWS	760	5436.4	375.5	2217.5	8029.41			
to DPR of	PMR	LIG								
construction of 760	/	MIG						1140.00	760.00	6129.40
EWS houses S.No. 12	MHADA	HIG								
(P), Talegaon, Pune		Total	760.00	5436.40	375.50	2217.51	8029.41			

PROJECT INFORMATION

Carpet Area sq.mt. Of EWS	30	Tentative Sale Price Per Unit 10.56							
Area of Land:	1.3 Ha								
Ownership of Land:	GoM								
Reservation on Land:	R zone								
No. of EWS beneficiaries covered in		Gen	SC	ST	OBC	Other	Total		
the project:		380	84	46	0	250	760		
Whether the provisions of Civic infrastructure has been made as per applicable State norms/ CPHEEO									
norms/ IS code / NBC?									
i) Water Supply (Yes / No)	Yes								
ii) Sewerage (Yes / No)	Yes								
iii) Road (Yes / No)	Yes								
iv) Storm water drain (Yes ,	Yes								
v) External Electrification (Yes								
vi) Solid waste managemen	Yes								
vii) Any other, Specify)		Rain water harvesting,STP							



THANK YOU!!