

# Projects at a glance

SI. No	Component	Implementing Agency	No of Proposals	EWS DU	LIG Dus	MIG	HIG	Shops
1	AHP	Respective Urban Local Body	8	68011	47676	888	772	6
2	AHP under PPP	Respective Project Proponent	8	18419	5712	0	0	0
3	Joint Venture	Respective Project Proponent	2	9386	0	0	0	0
4	BLC	Respective Urban Local Body	44	27013	0	0	0	0
		Total	62	122829	53388	888	772	6
		AHP / PPP Propo	sal for Ratificatio	on of DPF	ł			
4	AHP / PPP Proposal for Ratification of DPR	Respective Project Proponent	3	44710	13908	0	0	0

Total Number of Dwelling Units: 176217 (122829 EWS + 53388 LIG)

Total Number of Dwelling Units for Ratification of DPR : 58618 (44710 EWS + 13908 LIG)

## **PROGRESS OF PROJECTS**



Verticals	Houses Approved	Work order Issued		Grounded/	In Progress		Completed
			Foundation	Lintel	Roof Casted	Total	
ISSR	2,23,237	69,548	-	-	-	-	2360
АНР	4,29,210	45,237	10,088	3,701	3,387	-	3674
BLC (N/E)	1,79,457	31,453	7,784	3,964	5,105	-	4,984
CLSS	Till 28.08.2019	9, upfront subsi	dy of <b>Rs 3870.9</b>	9 Cr. released t	o <b>1,65,120</b> bene	ficiaries.	

Note: Provide the details of relevant projects


**BLC Completed houses photos** 

















# Details of projects under AHP

46/1 : Construction of 2478 EWS, 552 LIG, 848 MIG, and 772 HI G, at S.No 29C, T.S No. 50, at Pahadi Goregaon, Goregaon (W)

# Construction of 2478 EWS, 552 LIG, 848 MIG, and 772 HIG, at S.No 29C, T.S No. 50, at Pahadi Goregaon, Goregaon (W)

Name of Scheme	Name of City /	No. C	)f Dus		Proje	ect Cost		Gol Share	GoM Share	I/A Share	Benefici ary
	Impl. Agency			Housing	Infra	Others	Total				Share
Construction of 2478 EWS, 552	Mumbai Board	EWS	2478				52700.36				
LIG, 848 MIG, and 772 HIG, at	MHADA	LIG	552								
S.No 29C, T.S No.		MIG	848								
50, at Pahadi Goregaon,		HIG	772					3717	2478	0	46505.4
Goregaon (W)		Shops	0								
		Total	4650	0.0	0.0	0.0	0.0				

# Construction of 2478 EWS, 552 LIG, 848 MIG, and 772 HIG, at S.No 29C, T.S No. 50, at Pahadi Goregaon, Goregaon (W)

					[					
Carpet Area sq.mt. Of EWS		Sale Pr	ice (wi	th out G	<u>Govt. Gr</u>	ant)		21.267		
Area of Land:		Sale Pr	Sale Price (with Gol, GoM, ULB Grant) 18.767							
Ownership of Land:	Government	of Maha	of Maharashtra							
Reservation on Land:	Affordable ho	ousing,	Sale P	rice Rat	:e/Sq.m	. of CA				
	Play ground	d, D.P								
	Road, Gar	den,								
	Sports Corr	nplex,								
No. of EWS beneficiaries co	vered in the	Gen	SC	ST	OBC	Other	Total	Min	ority	
project:					_					
Whether the provisions of Civ	ic infrastructu	ure has	been r	nade as	per ap	olicable	State	norms/ (	PHEEO	
norms/ IS code / NBC?										
i) Water Supply (Yes / No)					٢	ſes				
ii) Sewerage (Yes / No)					١	<i>Y</i> es				
iii) Road (Yes / No)					١	ſes				
iv) Storm water drain (Yes / N	o)				١	<b>Yes</b>				
v) External Electrification (Yes	Yes									
vi) Solid waste management (	) Solid waste management (Yes / No)				N	ſes				
vii) Any other, Specify)										

## 46/2 : Construction of 322 EWS Dus on DP reservation No 15, F. S. No 297 Udgir

#### Construction of 322 EWS Dus on DP reservation No 15, F.S. No 297 Thalves Udgir

Name of Scheme	Name of City /	No. C	)f Dus		Proje	ect Cost		Gol Share	GoM Share	I/A Share	Benefici ary
	Impl. Agency			Housing	Infra	Others	Total				Share
Construction of 322 EWS Dus on	Udgir Municip	EWS	322				2843.543				
DP reservation No 15, F.S. No	al Council	LIG									
297 Thalves	Council	MIG									
Udgir		HIG						483	322	0	2038.5
		Shops									
		Total	322	0.0	0.0	0.0	0.0				

#### Construction of 322 EWS Dus on DP reservation No 15, F.S. No 297 Thalves Udgir

					[				
Carpet Area sq.mt. Of EWS		Sale Pr	ice (wi	th out G	Govt. Gr	ant)		8.831	
Area of Land:		Sale Pr	ice (wi	th Gol, (	GoM, U	LB Grar	nt)	6.331	
Ownership of Land:	Udgir Munici	pal Cou	ncil						
Reservation on Land:	Housing	for	Sale P	rice Rat	:e/Sq.m	. of CA			
	Dishous								
No. of EWS beneficiaries co	vered in the	Gen	SC	ST	OBC	Other	Total	Min	ority
project:									
Whether the provisions of Civ	ic infrastructu	ire has	been n	nade as	per app	olicable	State	norms/ (	CPHEEO
norms/ IS code / NBC?									
i) Water Supply (Yes / No)					Y	ſes			
ii) Sewerage (Yes / No)					١	ſes			
iii) Road (Yes / No)					Y	ſes			
iv) Storm water drain (Yes / N	o)				Y	ſes			
v) External Electrification (Yes	5 / No)				Y	ſes			
vi) Solid waste management (	Yes / No)				١	ſes			
vii) Any other, Specify)									

**46/3 :** Construction of 240 EWS Dus on .S. No 90/1E at Devgad , Jamshende Dist. Sindhudurgr

### Construction of 240 EWS Dus on .S. No 90/1E at Devgad , Jamshende Dist. Sindhudurgr

Name of Scheme	Name of City /	No. C	)f Dus		Proje	ect Cost		Gol Share	GoM Share	I/A Share	Benefici ary
	Impl. Agency			Housing	Infra	Others	Total				Share
Construction of 240 EWS Dus on	Devgad - Jamshen	EWS	240				2154.22				
	de Nagar Panchay	LIG									
Jamshende Dist.	at	MIG									
Sindhudurgr		HIG						360	240	0	1554.2
		Shops									
		Total	240	0.0	0.0	0.0	0.0				

### Construction of 240 EWS Dus on .S. No 90/1E at Devgad , Jamshende Dist. Sindhudurgr

Carpet Area sq.mt. Of EWS		Sale Pr	ice (wi	<u>th out G</u>	Govt. Gr	ant)		8.976		
Area of Land:		Sale Pr	ice (wi	th Gol, (	GoM, U	LB Grar	nt)	6.476		
Ownership of Land:	Devgad - Jam	ns hen de	hende Nagar Panchayat							
Reservation on Land:	Exclusive Tu	orism	Sale P	rice Rat	e/Sq.m	. of CA				
	Zone 2	2								
No. of EWS beneficiaries co	vered in the	Gen	SC	ST	OBC	Other	Total	Mir	nority	
project:					•			-		
Whether the provisions of Civ	vic infrastructu	ire has	been n	nade as	per app	olicable	State	norms/ (	CPHEEO	
norms/ IS code / NBC?										
i) Water Supply (Yes / No)		Yes								
ii) Sewerage (Yes / No)					١	/es				
iii) Road (Yes / No)					١	/es				
iv) Storm water drain (Yes / N	o)				١	/es				
v) External Electrification (Yes	s / No)				١	/es				
vi) Solid waste management (	Yes / No)				١	/es				
vii) Any other, Specify)										

# 46/4 :Construction of 1125 EWS Dus on .S. No117 & 118 at Ner e, Tal Mulshi, Dist Pune

### Construction of 1125 EWS Dus on .S. No117 & 118 at Nere, Tal Mulshi, Dist Pune

Name of Scheme	Name of City /	No. C	)f Dus		Proje	ect Cost		Gol Share	GoM Share	I/A Share	Benefici ary
	Impl. Agency			Housing	Infra	Others	Total				Share
Construction of 1125 EWS Dus	PMRDA	EWS	1152				11052.81				
on .S. No117 & 118 at Nere, Tal		LIG									
Mulshi, Dist Pune		MIG									
		HIG						1728	1152	0	8172.8
		Shops									
		Total	1152	0.0	0.0	0.0	0.0				

#### Construction of 1125 EWS Dus on .S. No117 & 118 at Nere, Tal Mulshi, Dist Pune

Carpet Area sq.mt. Of EWS		Sale Pr	ice (wi	<u>th out G</u>	iovt. Gr	ant)		9.594	
Area of Land:		Sale Price (with Gol, GoM, ULB Grant) 7.094							
Ownership of Land:	Government	of Maha	arashtr	а					
Reservation on Land:	iral	Sale P	rice Rat	e/Sq.m	. of CA				
No. of EWS beneficiaries co	vered in the	Gen	SC	ST	OBC	Other	Total	Minorit	y
project:									
Whether the provisions of Civ	vic infrastructu	ure has	been r	nade as	per app	olicable	State	norms/ CPH	EEO
norms/ IS code / NBC?									
i) Water Supply (Yes / No)					١	/es			
ii) Sewerage (Yes / No)					γ	/es			
iii) Road (Yes / No)					γ	/es			
iv) Storm water drain (Yes / N	0)				Y	/es			
) External Electrification (Yes / No)		Yes							
vi) Solid waste management (Yes / No)					Ŋ	/es			

## Issues

1) Its Government Land and it is not in possession of the implementing agency PMRDA.

46/5 : Construction of 91 EWS at Ambedkar Nagar , Baramati

### Construction of 91 EWS at Ambedkar Nagar, Baramati

Name of Scheme	Name of City /	No. C	)f Dus		Proje	ect Cost		Gol Share	GoM Share	I/A Share	Benefici ary
	Impl. Agency			Housing	Infra	Others	Total				Share
Construction of 91 EWS at	Baramati Municip	EWS	91				715.26				
Ambedkar Nagar , Baramati	al Council	LIG									
, baramati	Council	MIG									
		HIG						137	91	0	487.8
		Shops	6								
		Total	91	0.0	0.0	0.0	0.0				

### Construction of 91 EWS at Ambedkar Nagar , Baramati

Carpet Area sq.mt. Of EWS		Sale Pr	ice (wi	<u>th out G</u>	iovt. Gr	ant)		7.860
Area of Land:		Sale Price (with Gol, GoM, ULB Grant)						5.360
Ownership of Land:	Govt land to	be trans	ferred	to Mun	icipal C	Council		
Reservation on Land:	Resident	ial	Sale P	rice Rat	e/Sq.m	. of CA		
No. of EWS beneficiaries co	vered in the	Gen	SC	ST	OBC	Other	Total	Minority
project:								
Whether the provisions of Civ	vic infrastructu	ire has	been n	nade as	per app	olicable	State I	norms/ CPHEEO
norms/ IS code / NBC?								
i) Water Supply (Yes / No)					١	/es		
ii) Sewerage (Yes / No)					Ŋ	/es		
iii) Road (Yes / No)					٢	/es		
iv) Storm water drain (Yes / N	0)	Yes						
v) External Electrification (Yes	s / No)	Yes						
vi) Solid waste management (				Ŋ	/es			

**46/6 :** Construction of 520 EWS, 84 LIG, and 40 MIG on C.T.S No. 63/1A, 119, and 211 at city Solapur, District Solapur

# Construction of 520 EWS, 84 LIG, and 40 MIG on C.T.S No. 63/1A, 119, and 211 at city Solapur, District Solapur

Name of Scheme	Name of City /	No. Of Dus				Gol Share	GoM Share	I/A Share	Benefici ary			
	Impl. Agency			Housing	Infra	Others	Total				Share	
Construction of 520 EWS, 84 LIG,	Maharas htra	EWS	520				4802.4					
and 40 MIG on C.T.S No. 63/1A, 119, and 211 at	Housing Develop ment Corporat ion Limited	Housing LI Develop ment MI Corporat ion HI	LIG	84								
			MIG	40								
			HIG						780	520	0	3502.4
		Shops										
		Total	644	0.0	0.0	0.0	0.0					

# Construction of 520 EWS, 84 LIG, and 40 MIG on C.T.S No. 63/1A, 119, and 211 at city Solapur, District Solapur

Carpet Area sq.mt. Of EWS		Sale Pr	ice (wi	9.235							
Area of Land:		Sale Price (with Gol, GoM, ULB Grant)						6.735			
Ownership of Land:	Government	of Maharashtra									
Reservation on Land:			al Sale Price Rate/Sq.m. of CA								
No. of EWS beneficiaries covered in the			SC	ST	OBC	Other	Total	Minority			
project:											
Whether the provisions of Civ	ure has been made as per applicable State norms/ CPHEEO										
norms/ IS code / NBC?											
i) Water Supply (Yes / No)	Yes										
ii) Sewerage (Yes / No)	Yes										
iii) Road (Yes / No)	Yes										
iv) Storm water drain (Yes / N	Yes										
v) External Electrification (Yes	Yes										
vi) Solid waste management (	Yes										

## Issues

1) The DPR for Construction of 64 EWS Tenements on C.T.S No. 119 proposed by MHAD A Pune Board is already approved in SLSMC dated 22/2/2019 and CSMC 25/2/2019 if present proposal is approved the proposal approved for the Pune Board will have to be cancelled in the CSMC meeting

2) Government land.

# 46/7 : Construction of 1000 EWS at Gut No 92/2, 86/3B Dahitne Taluka North Solapur, District Solapur

# Construction of 1000 EWS at Gut No 92/2, 86/3B Dahitne Taluka North Solapur, District Solapur

Name of Scheme	Name of City /	No. Of Dus				Gol Share	GoM Share	I/A Share	Benefici ary		
Impl. Agency				Housing	Infra	Others	Total				Share
Construction of 1000 EWS at Gut	Chairma n	EWS	1000				6230				
No 92/2, 86/3B Dahitne Taluka	Rashtrat ej Atal	LIG									
North Solapur,	Kaamgar	MIG									
District Solapur	Gruhnir man	HIG						1500	1000	0	3730.0
	Sahakari Sanstha <mark>Sho</mark> r	Shops									
		Total	1000	0.0	0.0	0.0	0.0				

### Issues

1) The project is on the line of Raynagar project in which Rashtratej Atal Kamgar Griha nirman sahakari sanstha will execute the project.

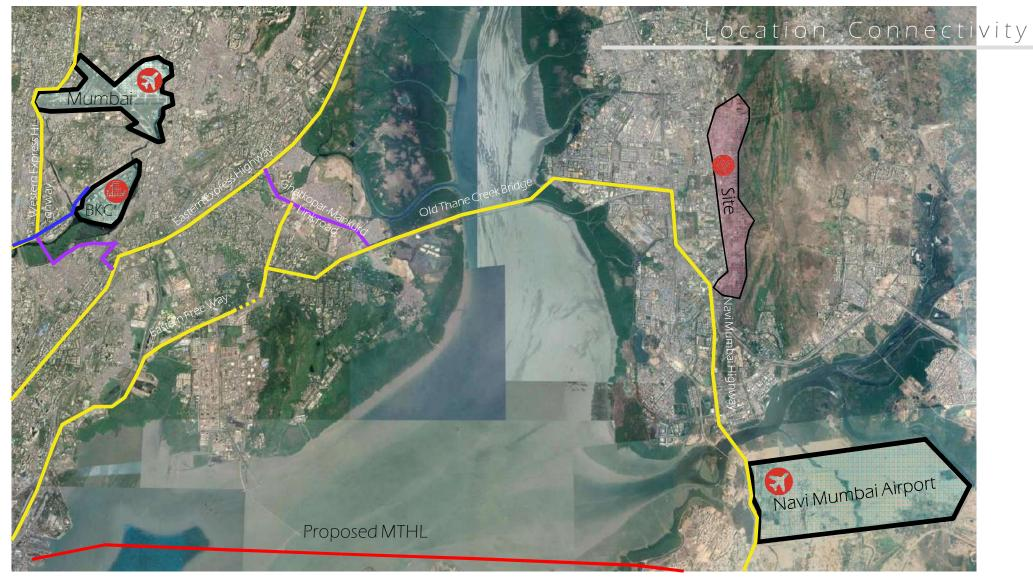
# 46/8 : Construction of 62208 EWS and 47040 LIG DUs at Sanpada , Navi Mumbai

#### Construction of 62208 EWS and 47040 LIG DUs at Sanpada , Navi Mumbai

Name of Scheme	Name of City /	City / No. (			ect Cost		Gol Share	GoM Share	I/A Share	Beneficiary Share	
	Impl. Agency			Housing	Infra	Others	Total				
Construction of 62208 EWS and 47040 LIG DUs at Sanpada , Navi Mumbai	CIDCO	EWS	62208				1237502				
		LIG	47040					93312	62208	0	1081982.0
		MIG									
		HIG									
		Shops									
		Total	109248	0.0	0.0	0.0	0.0				

#### Construction of 62208 EWS and 47040 LIG DUs at Sanpada , Navi Mumbai

Carpet Area sq.mt. Of EWS		Sale Pr	ice (wi	<u>th out G</u>	<u>iovt. Gr</u>	ant)		19.893	
Area of Land:		Sale Pr	ice (wi	th Gol, (	GoM, U	LB Grar	nt)	17.393	
Ownership of Land:	CIDCO land								
Reservation on Land:	Resident	ial	Sale P	rice Rat	e/Sq.m	. of CA			
No. of EWS beneficiaries co	vered in the	ed in the Gen SC ST OBC Other Total						Mino	ority
project:									
Whether the provisions of Civ	vic infrastructu	ire has	been n	nade as	per app	olicable	State I	norms/CI	PHEEO
norms/ IS code / NBC?									
i) Water Supply (Yes / No)					Y	/es			
ii) Sewerage (Yes / No)					Y	/es			
iii) Road (Yes / No)					٢	/es			
iv) Storm water drain (Yes / N	o)				٢	/es			
v) External Electrification (Yes	s / No)				Ŋ	/es			
vi) Solid waste management (	Yes / No)	Yes							

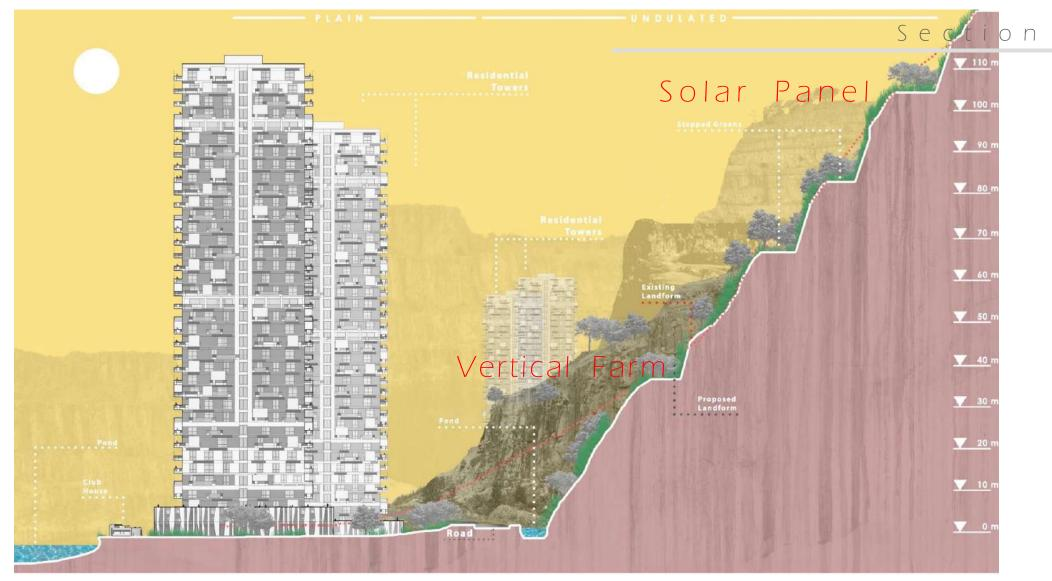






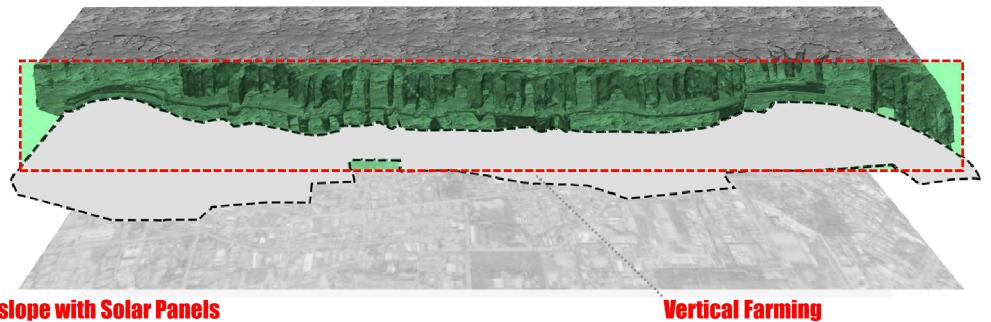








01Solar Panels & Vertical Green Farming



#### **Hill slope with Solar Panels**















### 02 Central Green Belt







03

#### Community Green













Rock catchment surface reservo

## 05 Rain Water Harvesting Ponds



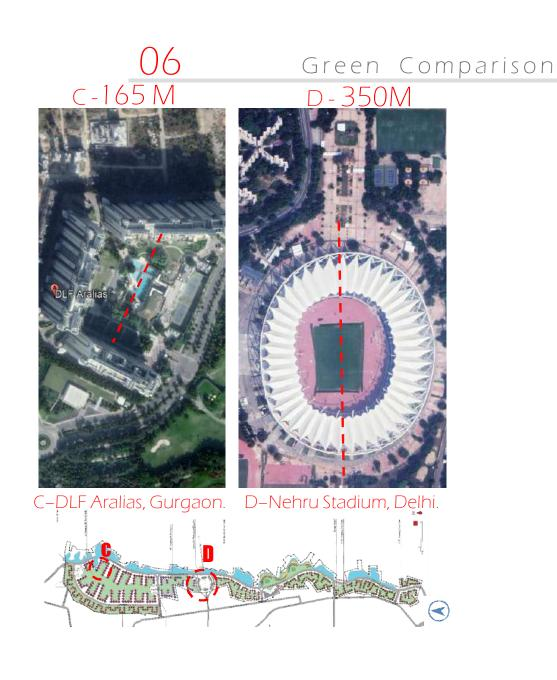


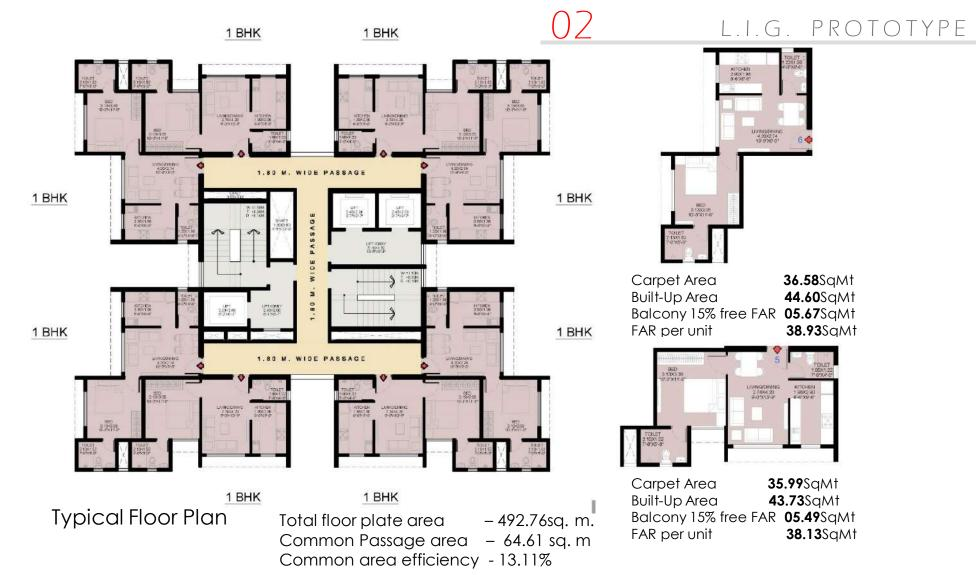
## **135** Acres

# **30 Days**

10,90,000 cubic meter ann Wallater Reservoir y from rainfall







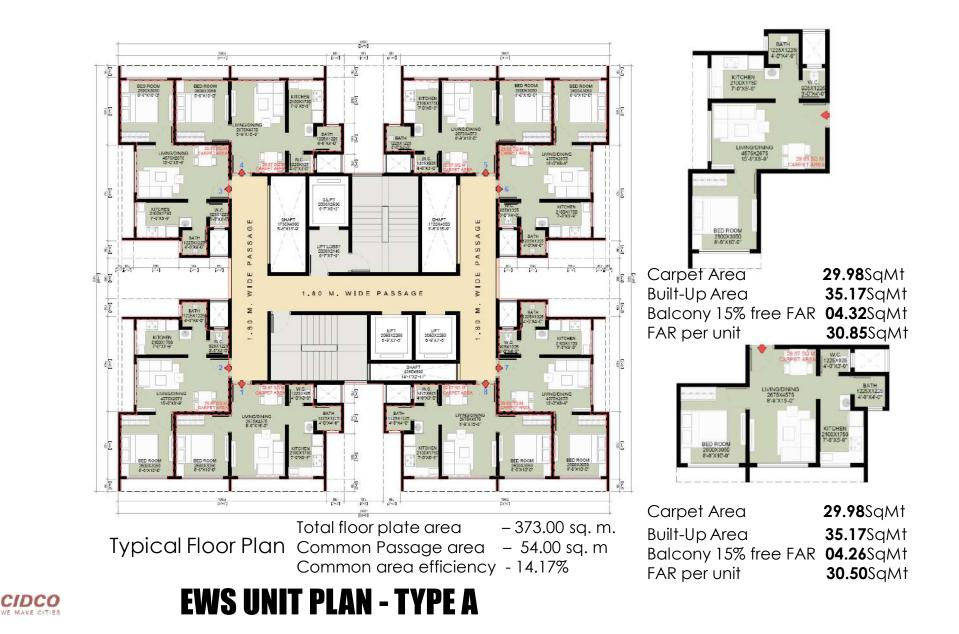


## LIG UNIT PLAN – Type A



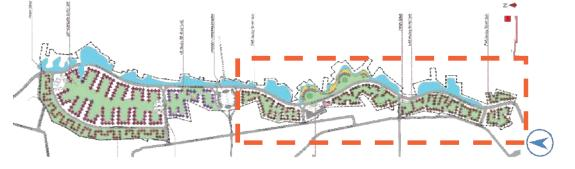


## LIG UNIT PLAN – Type B



04 Housing count





# **3.5 Crore** Sq. ft

#### dedicated for L.I.G. housing.

# **62,200 Houses**



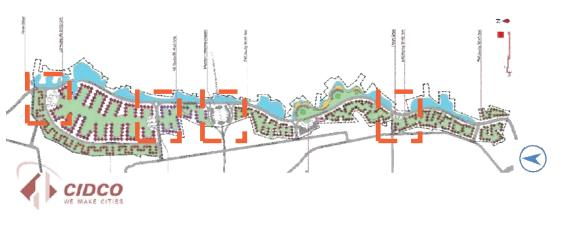
# **3.8 Crore** Sq. ft

dedicated for L.I.G. hou sing.

# **LIG** 47,000 Houses








## **32 Acres**

dedicated for Primary & Secondar y

School









## FSI Statement

				CIDCO HO	DUSING SCH		RYLAND_N	AVI MUMBAI						
													Dat	te - 20 AUG 201
Plot Area (m2)														2028166.
RG Area (m2)														304224.
Net Plot Area (m2)														1723941.
FSI to be achieved														2.6
FSI consumed														2.26
FSI Area (m2)														4309852.8
						-								
	FSI Area (m2)	Built up Area (	Sq Ft)	Costin	g / Sq ft					Costing				
Commercial / Educational	215,492.64		3,479,344.13		4,000.0								13,9	17,376,500.30
Residential	4,375,135.99	8	3,828,303.02		2,448.90								205,28	87,131,269.93
	Toto	Il Costing				1							219,204,50	07,770.23
	FSI Area/Floor Plate (m2)	Built up Area / Floor Plate (m2)	Building Height	FSI Area / Building (m2)	Built up Area / Building (m2)	, No of Building	Total FSI	Area (m2)	Total Builtu	p Area (m2)	Unit	Count	Unit Distribution Percentage	Percentage
EWS Units														
30 m2	262.1	455.8	24	6290.7	10939.9	324	2038182.9	2038182.9	3544534.1	3544534.1	62208	62208	57	56.94
LIG Units														
1 ВНК	318.6	531.4	30	9558.5	15942.3	46	439690.1	2336953.1	733345.8	3872455.8	11040	47040	42	43.06
2 BHK	421.6	697.6	30	12648.4	20927.4	150	1897263.0	2336733.1	3139110.0	38/2433.8	36000	47040	43	43.08
		Total						4,375,135.99		7,787,839.37			109,248.0	



# Details of projects under AHP / PPP

**46/9 :** Construction of 294 EWS Dus at S.No.186/1/3 Kedgaon , Ahmednagar

#### Construction of 294 EWS Dus at S.No.186/1/3 Kedgaon , Ahmednagar

Name of Scheme	Name of City /		Of Dus		Proje	ect Cost		Gol Share	GoM Share	I/A Share	Benefici ary
	Impl. Agency			Housing	Infra	Others	Total				Share
Construction of 294 EWS Dus at	M/s Adarsh	EWS	294				2907.66				
S.No.186/1/3 Kedgaon ,	Builders &	LIG									
Ahmednagar	Promoter	MIG									
	s through	HIG						441	294	0	2172.7
	Ahmedn agar	Shops									
	Minicipa I Corporat	Total	294	0.0	0.0	0.0	0.0				

# Construction of 294 EWS $\,$ Dus at S.No.186/1/3 Kedgaon , Ahmednagar $\,$

Carpet Area sq.mt. Of EWS		Sale Pr	<u>ice (wi</u>	<u>th out G</u>	iovt. Gr	ant)		9.890	
Area of Land:		Sale Pr	ice (wi	th Gol, (	GoM, U	LB Grar	nt)	7.390	
Ownership of Land:	In the name of	of Sayya	d Ikba	Abdul (	Gafur 8	8 othe	rs Mou	J Projec <sup>-</sup>	t
Reservation on Land:	Resident	ial	Sale P	rice Rat	e/Sq.m	. of CA			
No. of EWS beneficiaries co	vered in the	Gen	SC	ST	OBC	Other	Total	Min	ority
project:									
Whether the provisions of Civ	ric infrastructu	ire has	been n	nade as	per app	olicable	State r	norms/ (	PHEEO
norms/ IS code / NBC?									
i) Water Supply (Yes / No)					Y	/es			
ii) Sewerage (Yes / No)					Y	/es			
iii) Road (Yes / No)					Y	/es			
iv) Storm water drain (Yes / N	Yes								
v) External Electrification (Yes	s / No)	Yes							
vi) Solid waste management (				Ŋ	/es				

#### Issues

1) The SLSMC has directed project proponent to complete transfer of land in his name and approval to the project is subjected to this observation.

**46/10**: Construction of 258 EWS at S. No. 299 H.No. 2/ 1, Lohagaon, Pune

#### Construction of 258 EWS at S. No. 299 H.No. 2/1, Lohagaon, Pune

Name of Scheme	Name of City /	No.	Of Dus		Proje	ect Cost		Gol Share	GoM Share	I/A Share	Benefici ary
	Impl. Agency			Housing	Infra	Others	Total				Share
Construction of 258 EWS at S.	M/s Khandve	EWS	258				3961.59				
No. 299 H.No. 2/1, Lohagaon,	Nirvana Realty	LIG									
Pune	through	MIG									
	Pune Board	HIG						387	258	0	3316.6
		Shops									
		Total	258	0.0	0.0	0.0	0.0				

Carpet Area sq.mt. Of EWS		Sale Pr	ice (wi	<u>th out G</u>	Govt. Gr	ant)		15.350
Area of Land:		Sale Pr	ice (wi	th Gol, (	GoM, U	LB Grar	nt)	12.850
Ownership of Land:	In the name of	of Proje	ct Prop	onent				
Reservation on Land:	Resident	ial	Sale P	rice Rat	e/Sq.m	. of CA		
No. of EWS beneficiaries co	vered in the	Gen	SC	ST	OBC	Other	Total	Minority
project:								
Whether the provisions of Civ	vic infrastructu	ire has	been n	nade as	per app	olicable	State r	norms/ CPHEEO
norms/ IS code / NBC?								
i) Water Supply (Yes / No)					Y	/es		
ii) Sewerage (Yes / No)					Y	/es		
iii) Road (Yes / No)					Y	/es		
iv) Storm water drain (Yes / N	lo)	Yes						
v) External Electrification (Yes	s / No)	Yes						
vi) Solid waste management (	(Yes / No)				Ŋ	/es		

**46/11 :** Construction of 132 EWS - I, 44 EWS -II, 20 EWS - III, 126 LIG - I, 44, LIG - II, 22 LIG -III at S.no 183/1, Daregaon city Malegaon , Di st.Nashik

# Construction of 132 EWS - I, 44 EWS -II, 20 EWS - III, 126 LIG - I, 44, LIG - II, 22 LIG -III at S.no 183/1, Daregaon city Malegaon, Dist.Nashik

Name of Scheme	Name of City /	No.	Of Dus		Proje	ect Cost		Gol Share	GoM Share	I/A Share	Benefici ary
	Impl. Agency			Housing	Infra	Others	Total				Share
Construction of 132 EWS - I, 44	M/s Fareha	EWS	196				2419.61				
EWS -II, 20 EWS - III, 126 LIG - I, 44,		LIG	192								
LIG - II, 22 LIG -III	Designer	MIG									
Daregaon city	s Pvt Ltd.	HIG						294	196	0	1929.6
Malegaon , Dist.Nashik		Shops									
		Total	388	0.0	0.0	0.0	0.0				

# Construction of 132 EWS - I, 44 EWS -II, 20 EWS - III, 126 LIG - I, 44, LIG - II, 22 LIG -III at S.no 183/1, Daregaon city Malegaon , Dist.Nashik

Carpet Area sq.mt. Of EWS		Sale Pr	ice (wi	<u>th out G</u>	iovt. Gr	ant)		12.345	
Area of Land:		Sale Pr	ice (wi	th Gol, (	GoM, U	LB Grar	nt)	9.845	
Ownership of Land:	In the name I	Project	Propon	ent					
Reservation on Land:	Resident	ial	Sale P	rice Rat	e/Sq.m	. of CA			
No. of EWS beneficiaries co	vered in the	Gen	SC	ST	OBC	Other	Total	Mino	ority
project:									
Whether the provisions of Civ norms/ IS code / NBC?	ic infrastructu	ire has	been n	nade as	per app	olicable	State I	norms/ C	PHEEO
i) Water Supply (Yes / No)					Ŋ	(es			
ii) Sewerage (Yes / No)					١	/es			
iii) Road (Yes / No)					Y	/es			
iv) Storm water drain (Yes / N	o)				١	/es			
v) External Electrification (Yes	Yes								
vi) Solid waste management (	Yes / No)				Y	/es			

## **46/12 :** Construction of 2135EWS & 525 LIG at S.No. 298,249/1+2/ A,312,315,316/3,& 316/5 at Neral Tal. Karjat, Dist. Raigad.

# Construction of 2135EWS & 525 LIG at S.No. 298,249/1+2/A,312,315,316/3, & 316/5 at Neral Tal. Karjat, Dist. Raigad.

Name of Scheme	Name of City /	No. (	Of Dus		Proje	ect Cost		Gol Share	GoM Share	I/A Share	Benefici ary
	Impl. Agency			Housing	Infra	Others	Total				Share
Construction of 2135EWS & 525	M/s Sarah	EWS	1330				15612.73				
LIG at S.No. 298,249/1+2/A,3	Builders &	LIG									
12,315,316/3,&	Develop	MIG									
316/5 at Neral Tal. Karjat, Dist.	ers Pvt.Ltd.	HIG						1995	1330	0	12287.7
Raigad.	through Konkan	Shops									
	Board.	Total	1330	0.0	0.0	0.0	0.0				

### Construction of 2135EWS & 525 LIG at S.No. 298,249/1+2/A,312,315,316/3,

& <u>316/5 at Neral Tal. Karja</u>	t, Dist. Raig	ad.						
Carpet Area sq.mt. Of EWS		Sale Pr	ice (w	ith out G	<u>iovt. Gr</u>	ant)		11.739
Area of Land:		Sale Pr	ice (w	ith Gol,	GoM, U	LB Grar	nt)	9.239
Ownership of Land:	In the name of	of Shri J	itendra	a Durgap	orasad I	Pardesh	ni, Decla	ation given that
Reservation on Land:	Part Reside	ential,	Sale F	Price Rat	e/Sq.m	. of CA		
	part No	)-						
	Developmen	t Zone,						
No. of EWS beneficiaries cov	vered in the	Gen	SC	ST	OBC	Other	Total	Minority
project:								
Whether the provisions of Civ	ic infrastructu	ure has	been r	nade as	per ap	plicable	State I	norms/ CPHEEO
norms/ IS code / NBC?								
i) Water Supply (Yes / No)					١	Yes		
ii) Sewerage (Yes / No)					١	Yes		
iii) Road (Yes / No)					١	Yes		
iv) Storm water drain (Yes / N	Yes							
v) External Electrification (Yes	s / No)	Yes						
vi) Solid waste management (				\\	Yes			

#### Issues

1) The proposed site is outside 2km distance from ULB. The SLSMC directed to consider this project subjected to the directives of Hon. Chief Minister regarding the outer distanc e limit. **46/13 :** Construction of 4224 EWS Dus under AHP/PPP verticle at U rli Devachi at S. No. 175, 176, 177/1, 178/1, 178/2, 179/2, 180/1A/ 1, 180/1A/2, 181/1A/1, 184/1, 185/1, 185/2, 190/2A, 190/3/1, 190 /4/2, 191/2/1, 213/1, 255/1, 255/3, 273 owned by Project propone nt Construction of 4224 EWS Dus under AHP/PPP verticle at Urli Devachi at S. No. 175, 176, 1 77/1, 178/1, 178/2, 179/2, 180/1A/1, 180/1A/2, 181/1A/1, 184/1, 185/1, 185/2, 190/2A, 1 90/3/1, 190/4/2, 191/2/1, 213/1, 255/1, 255/3, 273 owned by Project proponent

Name of Scheme	Name of City /	No.	Of Dus		Proje	ect Cost		Gol Share	GoM Share	I/A Share	Benefici ary
	Impl. Agency			Housing	Infra	Others	Total				Share
Construction of 4224 EWS Dus	Neptune Builders	EWS	4224				52800				
under AHP/PPP verticle at Urli	Develop ers Ltd.	LIG									
Devachi at S. No.	at Urli	MIG									
175, 176, 177/1, 178/1, 178/2,	Devachi, Dist.	HIG						6336	4224	0	42240.0
179/2, 180/1A/1, 180/1A/2,	Pune	Shops									
181/1A/1, 184/1, 185/1, 185/2, 190/2A, 190/3/1,		Total	4224	0.0	0.0	0.0	0.0				

Construction of 4224 EWS Dus under AHP/PPP verticle at Urli Devachi at S. No. 175, 176, 177/1, 178/1, 178/2, 179/2, 180/1A/1, 180/1A/2, 181/1A/1, 184/1, 185/1, 185/2, 190/2A, 190/3/1, 190/4/2, 191/2/1, 213/1, 255/1, 255/3, 273 owned by Project proponent

ojeet proponent									
Carpet Area sq.mt. Of EWS		Sale Pr	ice (wi	th out G	Govt. Gr	ant)		12.500	
Area of Land:		Sale Pr	ice (wi	th Gol,	GoM, U	LB Grai	nt)	10.000	
Ownership of Land:									
Reservation on Land:	Agriculture a	and No	Sale P	rice Rat		. of CA			
	Developmen								
No. of EWS beneficiaries co			SC	ST	OBC	Other	Total	Min	ority
project:								-	
Whether the provisions of Civ	vic infrastructu	ire has	been r	nade as	per ap	olicable	State	norms/ (	CPHEEO
norms/ IS code / NBC?									
i) Water Supply (Yes / No)					١	ſes			
ii) Sewerage (Yes / No)					١	ſes			
iii) Road (Yes / No)					١	ſes			
iv) Storm water drain (Yes / N	o)				١	ſes			
v) External Electrification (Yes	s / No)	Yes							
vi) Solid waste management (				N	ſes				

#### Issues

1) The report regarding the complaint against Neptune Developer is submitted by C.V.S.O. MHADA

**46/14 :** Development of PMAY Housing (Urban) in PPP mode under AHP verticle on survey Nos. 7/1, 7/3, 7/8, 8(p), 9/3, 9/4, 10/2/A, 10 /1, 12/23, 13/4. 15/3/A, 15/4/B, 15/2/A, 17/1, 18, 19/1, 20,21,22/1 2, 22/1, 22/2, 22/7, 22/13, 22/9, 23, 24, 26, 27, 28, 29, 30, 31/1, 32, 33, 34/1/A, 34/1/B, 54/2, 56/1, 56/2, 56/3, 56/6, 56/9, 56/10, 56/1 1, 57/1, 57/2/A, 57/8 at village Dive-Anjur, Tal. Chivandi, Dist. Than

**e** 

Development of PMAY Housing (Urban) in PPP mode under AHP verticle on survey Nos. 7/1, 7/3, 7/8, 8(p), 9/3, 9/4, 10/2/A, 10/1, 12/23, 13/4. 15/3/A, 15/4/B, 15/2/A, 17/1, 18, 19/1, 20,21,22/12, 22/1, 22/2, 22/7, 22/13, 22/9, 23, 24, 26, 27, 28, 29, 30, 31/1, 32, 33, 34/1/A, 34/1/B, 54/2, 56/1, 56/2, 56/3, 56/6, 56/9, 56/10, 56/11, 57/1, 57/2/A, 57/8 at village Dive-Anjur, Tal. Chivandi, Dist. Thane

Name of Scheme	Name of City /	No. (	Of Dus		Proje	ect Cost		Gol Share	GoM Share	I/A Shar	Beneficia ry Share
	Impl. Agency			Housing	Infra	Others	Total			е	,
Development of PMAY Housing	Indian Corporat	EWS	11139				245842				
(Urban) in PPP mode under AHP	ion Through	LIG	5520								
verticle on survey	it's	MIG									
Nos. 7/1, 7/3, 7/8, 8(p), 9/3,	proprieto r Mr.	HIG						16709	11139	0	217994.5
9/4, 10/2/A, 10/1, 12/23,	Rudrapra tap	Shops									
13/4. 15/3/A, 15/4/B, 15/2/A, 17/1, 18, 19/1,	Tripathi through consorti	Total	16659	0.0	0.0	0.0	0.0				
17/1, 18, 19/1,	•	TUtal	10033	0.0	0.0	0.0	0.0				

Development of PMAY Housing (Urban) in PPP mode under AHP verticle on survey Nos. 7/1, 7/3, 7/8, 8(p), 9/3, 9/4, 10/2/A, 10/1, 12/23, 13/4 . 15/3/A, 15/4/B, 15/2/A, 17/1, 18, 19/1, 20,21,22/12, 22/1, 22/2, 22/7, 22/13, 22/9, 23, 24, 26, 27, 28, 29, 30, 31/1, 32, 33, 34/1/A, 34/1/B, 5 4/2, 56/1, 56/2, 56/3, 56/6, 56/9, 56/10, 56/11, 57/1, 57/2/A, 57/8 at village Dive-Anjur, Tal. Chivandi, Dist. Thane

Carpet Area sq.mt. Of EWS		Sale Pr	ice (wi	<u>th out G</u>	iovt. Gr	ant)		22.070	
Area of Land:		Sale Pr	ice (wi	th Gol, (	GoM, U	LB Grar	nt)	19.570	
Ownership of Land:	Indian Corpoi	ration T	hrough	n it's pro	prietor	Mr. Ru	draprat	ap Tripa	thi
Reservation on Land:	1. R zor	ie	Sale P	rice Rat	e/Sq.m	. of CA			
	2. 100 Mtr.	wide							
No. of EWS beneficiaries co		Gen	SC	ST	OBC	Other	Total	Min	ority
project:								-	
Whether the provisions of Civ	ic infrastructu	ire has	been n	nade as	per app	olicable	State I	norms/ (	PHEEO
norms/ IS code / NBC?									
i) Water Supply (Yes / No)					Y	/es			
ii) Sewerage (Yes / No)					Y	/es			
iii) Road (Yes / No)					Y	/es			
iv) Storm water drain (Yes / N				Y	/es				
v) External Electrification (Yes / No)					Ŋ	/es			
vi) Solid waste management (				Ŋ	(es				

#### Issues

1) The proposed site is more than 2km distance from ULB. The SLSMC directed to consid er this project subjected to the directives of Hon. Chief Minister regarding the outer distance limit.

2) The SLSMC has also as regards pricing more than 20% above ASR rates, sub-committee will go through the issue and the approval is subjected to the outcome of the sub committee.

#### 46/15 : Construction of 348 EWS S.No.107/2 Pachora

#### Construction of 348 EWS S.No.107/2 Pachora

Name of Scheme	Name of City /		Of Dus		Proje	ect Cost		Gol Share	GoM Share	I/A Share	Benefici ary
	Impl. Agency			Housing	Infra	Others	Total				Share
Construction of 348 EWS	M/s Mangal	EWS	348				2950				
S.No.107/2 Pachora	Infra through	LIG									
	Nashik	MIG									
	Board	HIG						522	348	0	2080.0
		Shops									
		Total	348	0.0	0.0	0.0	0.0				

### Construction of 348 EWS S.No.107/2 Pachora

	3 3.NO.107	/Z Fac	nora						
Carpet Area sq.mt. Of EWS		Sale Pr	ice (wi	th out G	iovt. Gr	ant)		6.27 to 9.08	
Area of Land:		Sale Pr	ice (wi	th Gol,	GoM, U	LB Grar	nt)	3.77 to 6.58	
Ownership of Land:	In the name	of Vaishali Lalwan one of the partner of Mangal Infra							
Reservation on Land:	Agricultu	ral	Sale P						
No. of EWS beneficiaries co	vered in the	Gen	SC	ST	OBC	Other	Total	Minority	
project:									
Whether the provisions of Civ	vic infrastructu	ire has	been r	nade as	per ap	olicable	State	norms/ CPHEEO	
norms/ IS code / NBC?									
i) Water Supply (Yes / No)					١	Yes			
ii) Sewerage (Yes / No)					١	ſes			
iii) Road (Yes / No)					١	ſes			
iv) Storm water drain (Yes / N	lo)	Yes							
v) External Electrification (Yes	s / No)	Yes							
vi) Solid waste management (				N	ſes				

## **46/16 :** Construction of 630 EWS on S.No.105/2/1 (Gate No.249) Pachora

#### Construction of 630 EWS on S.No.105/2/1 (Gate No.249) Pachora

Name of Scheme	Name of City /		Of Dus		Proje	ect Cost		Gol Share	GoM Share	I/A Share	Benefici ary
	Impl. Agency			Housing	Infra	Others	Total				Share
Construction of 630 EWS on	M/s Shree	EWS	630				5602				
S.No.105/2/1 (Gate No.249)	Swami land	LIG									
Pachora	Develop	MIG									
	ers through	HIG						945	630	0	4027.0
	Nashik Board	Shops									
		Total	630	0.0	0.0	0.0	0.0				

#### Construction of 630 EWS on S.No.105/2/1 (Gate No.249) Pachora

		/ /	1					
Carpet Area sq.mt. Of EWS		Sale Pr	ice (wi	<u>th out G</u>	iovt. Gr	ant)		8.890
Area of Land:		Sale Pr	ice (wi	th Gol, (	GoM, U	LB Grar	nt)	6.390
Ownership of Land:	In the name F	Project	Propon	ent				
Reservation on Land:	Agricultu	ral	Sale P	rice Rat	e/Sq.m	. of CA		
					•			
No. of EWS beneficiaries co	vered in the	Gen	SC	ST	OBC	Other	Total	Minority
project:								
Whether the provisions of Civ	vic infrastructu	ire has	been r	nade as	per ap	olicable	State r	norms/ CPHEEO
norms/ IS code / NBC?								
i) Water Supply (Yes / No)					١	/es		
ii) Sewerage (Yes / No)					١	/es		
iii) Road (Yes / No)					١	<i>l</i> es		
iv) Storm water drain (Yes / N	o)				١	/es		
v) External Electrification (Yes / No)		Yes						
vi) Solid waste management (				N	/es			

### Details of Projects under Joint Venture

**46/17 :** Construction of 4240 at S.No. 67/1A/1, 67 2A/1, 67/3, 69/A, Majrewadi at Solapur, District Solapur

### Construction of 4240 at S.No. 67/1A/1, 67 2A/1, 67/3, 69/A, Majrewadi at Solapur, District Solapur

										Rs	. In Lakhs
Name of Scheme	Name of City /	No.	Of Dus		Proje	ect Cost		Gol Share	GoM Share	I/A Share	Benefici ary Share
	Impl. Agency			Housing	Infra	Others	Total				Share
Construction of 4240 at S.No.	Prime Develop	EWS	4240				37312				
67/1A/1, 67 2A/1, 67/3, 69/A,	er and	LIG	0								
Majrewadi at	htra	MIG	0					6360	4240		26712.0
Solapur, District Solapur	Housing Develop	Shops	0								
	ment Corporat ion	Total	4240	0.0	0.0	0.0	0.0				

### Construction of 4240 at S.No. 67/1A/1, 67 2A/1, 67/3, 69/A, Majrewadi at Solapur, District Solapur

Carpet Area sq.mt. Of EWS		Sale Pr	ice (wi	ith out G	Govt. Gr	ant)		8.8		
Area of Land:		Sale Pr	ice (w	ith Gol,	GoM, U	LB Grar	nt)	6.3		
Ownership of Land:	S. No 69/1A i	s in the	name	of proje	ect prop	onent P	rime D	evelope	r other	
Reservation on Land:	Resident	ial	Sale F	rice Rat	.e/Sq.m	. of CA				
No. of EWS beneficiaries co	vered in the	Gen	SC	ST	OBC	Other	Total	Min	ority	
project:										
Whether the provisions of Civ	vic infrastructu	ure has	been r	nade as	per ap	olicable	State I	norms/ (	PHEEO	
norms/ IS code / NBC?										
i) Water Supply (Yes / No)					١	ſes				
ii) Sewerage (Yes / No)					١	ſes				
iii) Road (Yes / No)					١	<i>l</i> es				
iv) Storm water drain (Yes / N	0)				١	<i>l</i> es				
v) External Electrification (Yes	Yes									
vi) Solid waste management (				\	ſes					

#### Issues

1) The SLSMC has also directed that the approval is subjected to the amendment in the G.R. of Govt of Maharashtra regarding J.V. with organization other than MHADA.

2) S.L.S.M.C. also directed Maharashtra Housing Development Corporation Ltd. And project proponent to clear the charge (Boza) on the land, the approval is subjected to this ob servation.

3) The scrutiny fees should be paid by the land owner, project proponent to MHADA and other undertakings required as per G.R. should be submitted by the land owner, project proponent

## **46/18 :** Construction of 5146 at S.No. 420/A8 and 3 Taluka South So lapur, District Solapur

#### Construction of 5146 at S.No. 420/A8 and 3 Taluka South Solapur, District Solapur

										Rs	. In Lakhs
Name of Scheme	Name of City / Impl.	No.	Of Dus			ect Cost		Gol Share	GoM Share	I/A Share	Benefici ary Share
	Agency			Housing	Infra	Others	Total				Share
Construction of 5146 at S.No.	Rajlaxmi Develop	EWS	5146				53312.6				
420/A8 and 3 Taluka South	ers and	LIG	0								
Solapur, District	Maharas	MIG	0					7719	5146		40447.6
Solapur		Shops	0								
	Develop ment Corporat	Total	5146	0.0	0.0	0.0	0.0				

#### Construction of 5146 at S.No. 420/A8 and 3 Taluka South Solapur, District Solapur

Carpet Area sq.mt. Of EWS		Sale Pr	ice (wi	th out G	iovt. Gr	ant)		10.36	
Area of Land:		Sale Pr	ice (wi	th Gol, (	GoM, U	LB Grar	nt)	7.86	
Ownership of Land:	In the Name	of Proje	ct prop	ponent					
Reservation on Land:	Resident	ial	Sale P	rice Rat	e/Sq.m	. of CA			
No. of EWS beneficiaries co	vered in the	Gen	SC	ST	OBC	Other	Total	Min	ority
project:									
Whether the provisions of Civ	vic infrastructu	ire has	been r	nade as	per app	olicable	State	norms/ (	PHEEO
norms/ IS code / NBC?									
i) Water Supply (Yes / No)		Yes							
ii) Sewerage (Yes / No)					Ŋ	/es			
iii) Road (Yes / No)					Ŋ	/es			
iv) Storm water drain (Yes / N				Ŋ	/es				
v) External Electrification (Yes	Yes								
vi) Solid waste management (				١	/es				

#### Issues

1) The SLSMC has also directed that the approval is subjected to the amendment in the G.R. of Govt of Maharashtra regarding J.V. with organization other than MHADA.

2) S.L.S.M.C. also directed Maharashtra Housing Development Corporation Ltd. And project proponent to clear the charge (Boza) on the land, the approval is subjected to this ob servation.

3) The scrutiny fees should be paid by the land owner, project proponent to MHADA and other undertakings required as per G.R. should be submitted by the land owner, project proponent

### Details of Projects under AHP / PPP for ratification of DPR

# **46/19 :** Construction of 260EWS Dus on S No./Gat No 3 47,Dapodi,Daund Dist.Pune

#### Construction of 260EWS Dus on S No./Gat No 347, Dapodi, Daund Dist. Pune

										Rs	. In Lakhs
Name of Scheme	Name of City /		Of Dus		Proje	ect Cost		Gol Share	GoM Share	I/A Share	Benefici ary
	Impl. Agency			Housing	Infra	Others	Total				Share
Construction of 260EWS Dus on S	M/s Deshmu	EWS	260				3151.2				
No./Gat No 347,Dapodi,Daun	kh Develop	LIG	0								
d Dist.Pune	ments	MIG	0					390	260		2501.2
	Through PMRDA	Shops	0								
		Total	260	0.0	0.0	0.0	0.0				

#### Construction of 260EWS Dus on S No./Gat No 347, Dapodi, Daund Dist. Pune

	PROJE	CT IN	FOR	MATIC	DN					
								10.10		
Carpet Area sq.mt. Of EWS		Sale Pr	ice (wi	<u>th out G</u>	<u>iovt. Gr</u>	ant)		12.12		
Area of Land:		Sale Pr	ice (wi	th Gol, (	GoM, U	LB Grar	nt)	9.62		
Ownership of Land:	Shri Madne 8	ر family	with F	POA to D	eshmu	kh				
Reservation on Land:	Resident	ial	Sale P	rice Rat	e/Sq.m	of CA				
No. of EWS beneficiaries co	vered in the	Gen	SC	ST	OBC	Other	Total	Min	ority	
project:										
Whether the provisions of Civ	vic infrastructu	ure has	been r	nade as	per app	blicable	State	norms/ (	PHEEO	
norms/ IS code / NBC?										
i) Water Supply (Yes / No)		Yes								
ii) Sewerage (Yes / No)					١	/es				
iii) Road (Yes / No)					١	/es				
iv) Storm water drain (Yes / N	o)				١	/es				
v) External Electrification (Yes	s / No)				١	/es				
vi) Solid waste management (	(Yes / No)				١	/es				
vii) Any other, Specify)										

**46/20**: Construction of 174 EWS Dus and 79 LIG DUs u nder PPP on Private Land at Gat No. 215 (part), 216 (pa rt), 217, Boripardhi (Kadegaon), Tal. Daund

Construction of 174 EWS Dus and 79 LIG DUs under PPP on Priva te Land at Gat No. 215 (part), 216 (part), 217, Boripardhi (Kadegao n), Tal. Daund

Rs In Lakhs

											RS. IN Lakins
Name of Scheme	Name of City /		Of Dus		Proje	ect Cost		Gol Share	GoM Share	I/A Share	Beneficiary Share
	Impl. Agency			Housing	Infra	Others	Total				
Construction of 174 EWS Dus and	Daund (PMRDA)	EWS	174				2101.92				
79 LIG DUs under PPP on Private		LIG	79								
Land at Gat No.		MIG	0					261	174		1666.9
215 (part), 216 (part), 217,		Shops	0								
Boripardhi (Kadegaon), Tal. Daund		Total	253	0.0	0.0	0.0	0.0				

### Construction of 174 EWS Dus and 79 LIG DUs under PPP on Private Land at Gat No. 215 (part), 216 (part), 217, Boripardhi (Kadegaon), Tal. Daund

Carpet Area sq.mt. Of EWS		Sale Pr	ice (wi	th out G	ovt. Gr	ant)		12.08		
Area of Land:		Sale Pr	ice (wi	th Gol, (	GoM, U	LB Grar	nt)	9.58		
Ownership of Land:	Shri Sodanwa	ri Sodanwar & family with POA to Deshmukh								
Reservation on Land:	Resident	ential Sale Price Rate/Sq.m. of CA								
No. of EWS beneficiaries co	Gen	SC	ST	OBC	Other	Total	Min	ority		
project:										
Whether the provisions of Civ	vic infrastructu	ire has	been n	nade as	per app	olicable	State I	norms/ (	PHEEO	
norms/ IS code / NBC?										
i) Water Supply (Yes / No)		Yes								
ii) Sewerage (Yes / No)					Ŋ	/es				
iii) Road (Yes / No)		Yes								
iv) Storm water drain (Yes / N	Yes									
v) External Electrification (Yes / No)			Yes							
vi) Solid waste management (Yes / No)			Yes							

**46/21**: Construction of 62428EWS & 13829 LIG Dus in village Rajawali, Tal. Vasai Dist. Palghar

### Construction of 62428EWS & 13829 LIG Dus in village Rajawali, Tal. Vasai Dist. Palghar

Rs. In Lakhs

Name of Scheme	Name of City /	No.	Of Dus		Proje	ect Cost		Gol Share	GoM Share	I/A Share	Beneficiary Share
	Impl. Agency			Housing	Infra	Others	Total				
Construction of 62428EWS &	M/s Concept	EWS	44276				1255022				
13829 LIG Dus in village Rajawali,	ual Advisory	LIG	13829								
Tal. Vasai Dist.	Services	MIG	0					66414	44276		1144332.0
Palghar		Shops	0								
	Komkan Board	Total	58105	0.0	0.0	0.0	0.0				

### Construction of 62428EWS & 13829 LIG Dus in village Rajawali, Tal. Vasai Dist. Palghar

Carpet Area sq.mt. Of EWS		Sale Pr	ice (wi	th out G	<u>Govt. Gr</u>	ant)		27.39 To	29.18		
Area of Land:		Sale Price (with Gol, GoM, ULB Grant) 24.89 to 26.68									
Ownership of Land:	Different owr	ners Wit	th unr	egistere	edPoA to	o Projec	t Propo	onent for	r some		
	of lands.	lands.									
Reservation on Land:	Resident	dential Sale Price Rate/Sq.m. of CA									
No. of EWS beneficiaries co	Gen	SC	ST	OBC	Other	Total	Min	ority			
project:											
Whether the provisions of Civ	vic infrastructu	ire has	been r	nade as	per ap	olicable	State I	norms/ (	CPHEEO		
norms/ IS code / NBC?											
i) Water Supply (Yes / No)		Yes									
ii) Sewerage (Yes / No)					١	Yes					
iii) Road (Yes / No)					١	Yes					
iv) Storm water drain (Yes / N	Yes										
v) External Electrification (Yes	Yes										
vi) Solid waste management (	Yes										

#### Issues

1) The SLSMC directed that, as regards pricing more than 20% above ASR rates, sub-com mittee will go through the issue and the approval is subjected to the outcome of the sub committee.

Sr. No	ULB/IA	CITY	DISTRICT	EWS Du s				Benefici ary shar e (Rs. L acs)	EWS Project c ost (Rs. La cs)	it Cost	Benef sh are / Unit (Rs. Lacs )
46 / 22	Mukhed Municipal Coun cil	Mukhed	Nanded	563	844.50	563.00	0.000	2224.66	3632.160	6.45	3.95
46 / 23	Deolali Pravara Municipa I Council	Deolali Pravara	Ahmednaga r	159	238.50	159.00	0.000	702.55	1100.050	6.92	4.42
46 / 24	Kopargaon Municipal Co uncil	Kopargaon	Ahmednaga r	215	322.50	215.00	0.00	777.27	1314.77	6.12	3.62
46 / 25	Malkapur Municipal Cou ncil	Malkapur	Buldana	200	300.00	200.00	42.00	550	1092.00	5.46	2.75
46 / 26	Basmathnagar Municipal Council	Basmathnagar	Hingoli	360	540.00	360.00	0.00	1352.88	2252.88	6.26	3.76
46 / 27	Varangaon Municipal Co uncil	Varangaon	Jalgaon	104	156.00	104.00	29.80	335.92	625.72	6.02	3.23
46 / 28	Jalgaon Municipal Corpo ration	Jalgaon	Jalgaon	78	117.00	78.00	21.94	243.79	460.73	5.91	3.13
46 / 29	Jafrabad Nagar Panchya t	Jafrabad	Jalna	1000	1500.00	1000.00	0.000	3674.00	6174.000	6.17	3.67
46 / 30	Ichalkaranji Municipal Co uncil	Ichalkaranji	Kolhapur	90	135.00	90.00	25.28	280.63	530.91	5.90	3.12
46/ 31	Udgir Municipal Council	Udgir	Latur	90	135.00	90.00	28.337	341.730	595.067	6.61	3.80

Sr. N o	ULB/IA	CITY	DISTRICT	EWS Dus			•	Beneficiar y share (R s. Lacs)	EWS Project cost (Rs. Lacs)	Cost	Benef shar e / Unit (Rs. Lacs)
46 / 32	Renapur Nagar Panchay at	Renapur	Latur	483	724.50	483.00	0.00	1893.98	3101.48	6.42	3.92
46 / 33	Naigaon Nagar Panchay at	Naigaon	Latur	452	678.00	452.00	0.00	1715.15	2845.15	6.29	3.79
46 / 34	Latur Municipal Corpora tion	Latur	Latur	1234	1851.00	1234.00	365.26	4220.28	7670.54	6.22	3.42
46 / 35	Jalkot Nagar Panchyat	Jalkot	Latur	200	300.00	200.00	0.00	731.4	1231.40	6.16	3.66
46 / 36	Shiruranantpal Nagar Pa nchyat	Shiruranantpal	Latur	165	247.50	165.00	0.00	594.99	1007.49	6.11	3.61
46 / 37	NMRDA (Hingana Tehsil )	Hingana Tehsil (NMRDA )	Nagpur	2301	3451.50	2301.00	0.00	6711.01	12463.51	5.42	2.92
46 / 38	NMRDA (Saoner Tehsil)	Saoner Tehsil (NMRDA)	Nagpur	903	1354.50	903.00	0.00	2633.66	4891.16	5.42	2.92
46 / 39	NMRDA (Umred Tehsil)	Umred Tehsil (NMRDA)	Nagpur	9	13.50	9.00	0.00	26.25	48.75	5.42	2.92
46 / 40	NMRDA (Kamptee Tehsi I)	Kamptee (NMRDA)	Nagpur	485	727.50	485.00	0.00	1414.53	2627.03	5.42	2.92
46/ 41	NMRDA (Nagpur Rural T ehsil)	Nagpur Rural (NMRDA)	Nagpur	353	529.50	353.00	0.00	1029.55	1912.05	5.42	2.92

Sr. N o	ULB/IA	CITY	DISTRICT	EWS Dus			•	Beneficiar y share (R s. Lacs)	EWS Project cost (Rs. Lacs)	Cost	Benef shar e / Unit (Rs. Lacs)
46 / 42	NMRDA (Kuhi Tehsil)	Kuhi Tehsil (NMRDA)	Nagpur	172	258.00	172.00	0.00	501.65	931.65	5.42	2.92
46 / 43	NMRDA (Parshioni Tehsi l)	Parshioni Tehsil (NMRD A)	Nagpur	3216	4824.00	3216.00	0.00	#######	17419.67	5.42	2.92
46 / 44	NMRDA (Kalmeshwar T ehsil)	Kalmeshwar (NMRDA)	Nagpur	339	508.50	339.00	0.00	988.71	1836.21	5.42	2.92
46 / 45	NMRDA (Mouda Tehsil)	Mouda Tehsil (NMRDA)	Nagpur	1300	1950.00	1300.00	0.00	3791.53	7041.53	5.42	2.92
46 / 46	Degloor Municipal Coun cil	Degloor	Nanded	732	1098.00	732.00	0.000	2831.37	4661.370	6.37	3.87
46 / 47	Kinwat Municipal Counc il	Kinwat	Nanded	118	177.00	118.00	0.00	460.79	755.79	6.41	3.91
46 / 48	Parbhani Municipal Cor poration	Parbhani	Parbhani	621	931.50	621.00	110.48	2130.03	3793.01	6.11	3.43
46 / 49	Alandi Municipal Counci I	Alandi	Pune	47	70.50	47.00	0.000	182.548	300.048	6.38	3.88
46 / 50	Haveli Taluka PMRDA Li mit Pune	Haveli Tehsil (PMRDA)	Pune (PMRD A)	1070	1605.00	1070.00	0.00	5082.27	7757.267	7.25	4.75
46/ 51	Dound Taluka PMRDA Li mit Pune	Dound Tehsil (PMRDA)	Pune (PMRD A)	1862	2793.00	1862.00	0.00	8844.1	13499.095	7.25	4.75

Sr. N o	ULB/IA	CITY	DISTRICT	EWS Dus			•	Beneficiar y share (R s. Lacs)	EWS Project cost (Rs. Lacs)	Cost	Benef shar e / Unit (Rs. Lacs)
46 / 52	Purandar Taluka PMRD A Limit Pune	Purandar Tehsil (PMRD A)	Pune (PMRD A)	1521	2281.50	1521.00	0.00	7224.42	11026.919	7.25	4.75
46 / 53	Maval Taluka PMRDA Li mit Pune	Maval Tehsil (PMRDA)	Pune (PMRD A)	1398	2097.00	1398.00	0.00	6640.2	10135.196	7.25	4.75
46 / 54	Velhe Taluka PMRDA Li mit Pune	Velle Tehsil (PMRDA)	Pune (PMRD A)	866	1299.00	866.00	0.00	4113.31	6278.312	7.25	4.75
46 / 55	Mulshi Taluka PMRDA Li mit Pune	Mulshi Tehsil (PMRDA)	Pune (PMRD A)	182	273.00	182.00	0.00	864.46	1319.46	7.25	4.75
46 / 56	Khed Taluka PMRDA Li mit Pune	Khed Tehsil (PMRDA)	Pune (PMRD A)	2629	3943.50	2629.00	0.00	12487.2	19059.679	7.25	4.75
46 / 57	Sangli Miraj Kupwad Mu nicipal corporation	Sangli Miraj Kupwad	Sangli	91	136.500	91.00	0.00	394.03	621.53	6.83	4.33
46 / 58	Khadala Nagar Panchyat	Khandala	Satara	44	66.00	44.00	0.00	153.78	263.78	6.00	3.50
46 / 59	Akkalkot Municipal Cou ncil	Akkalkot	Solapur	58	87.00	58.00	7.42	226.15	378.57	6.53	3.90
46 / 60	Mangalveda Municipal Council	Mangalvedha	Solapur	107	160.50	107.00	0.00	377.39	644.89	6.03	3.53
46/ 61	Karmala Municipal Coun cil	Karmala	Solapur	42	63.00	42.00	0.00	180.642	285.64	6.80	4.30

Sr. N O	ULB/IA	CITY	DISTRICT				•	Beneficiar y share (R s. Lacs)	(Rs. Lacs)	Cost	Benef shar e / Unit (Rs. Lacs)
46 / 62	Hinganghat Municipal C ouncil	Hinganghat	Wardha	350	525.00	350.00	96.32	1533	2504.32	7.16	4.38
46 / 63	Yavatmal Municipal Cou ncil	Yavatmal	Yavatmal	300	450.000	300.00	0.00	1234.50	1984.50	6.62	4.12
46 / 64	Pandarkawada Municip al Council	Pandharkawada	Yavatmal	200	300.00	200.00	50.19	754.8	1304.99	6.52	3.77
46 / 65	Digras Municipal Counci I	Digras	Yawatmal	304	456.00	304.00	0	1135.90	1895.90	6.24	3.74

# BLC Project for cast gender modification request

#### Construction of 731 EWS houses at various locations under BLC in Aurangabad Municipal Corporation Limit District Aurangabad

			CATEGORY WISE I	BENEI	-CIAIRY	Nos.		EWS D		
ULB/IA	DISTRICT	Status	General Including OBC	GEN	SC	ST	ОВС	us	Male	Female
Aurangabad Municipal Corporation	Aurangabad	Previous	569	485	149	13	84	731	636	95
		Proposed for Sancti on	577	488	140	14	89	731	475	256



### Thank you